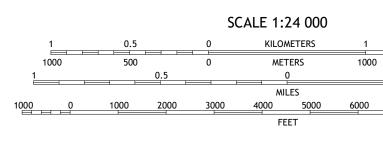
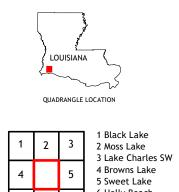


U.S. National Grid 100,000 - m Square ID

Grid Zone Designation

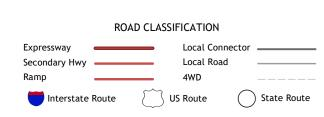


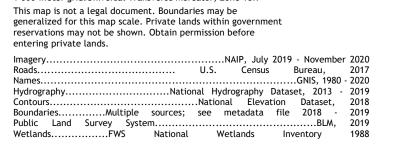


7 8 6 Holly Beach 7 Cameron

ADJOINING QUADRANGLES

8 Grand Bayou





Produced by the United States Geological Survey

North American Datum of 1983 (NAD83) World Geodetic System of 1984 (WGS84). Projection and 1 000-meter grid:Universal Transverse Mercator, Zone 15R

entering private lands.

CONTOUR INTERVAL 5 FEET
NORTH AMERICAN VERTICAL DATUM OF 1988 This map was produced to conform with the National Geospatial Program US Topo Product Standard, 2011. A metadata file associated with this product is draft version 0.6.18