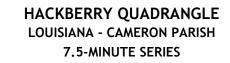
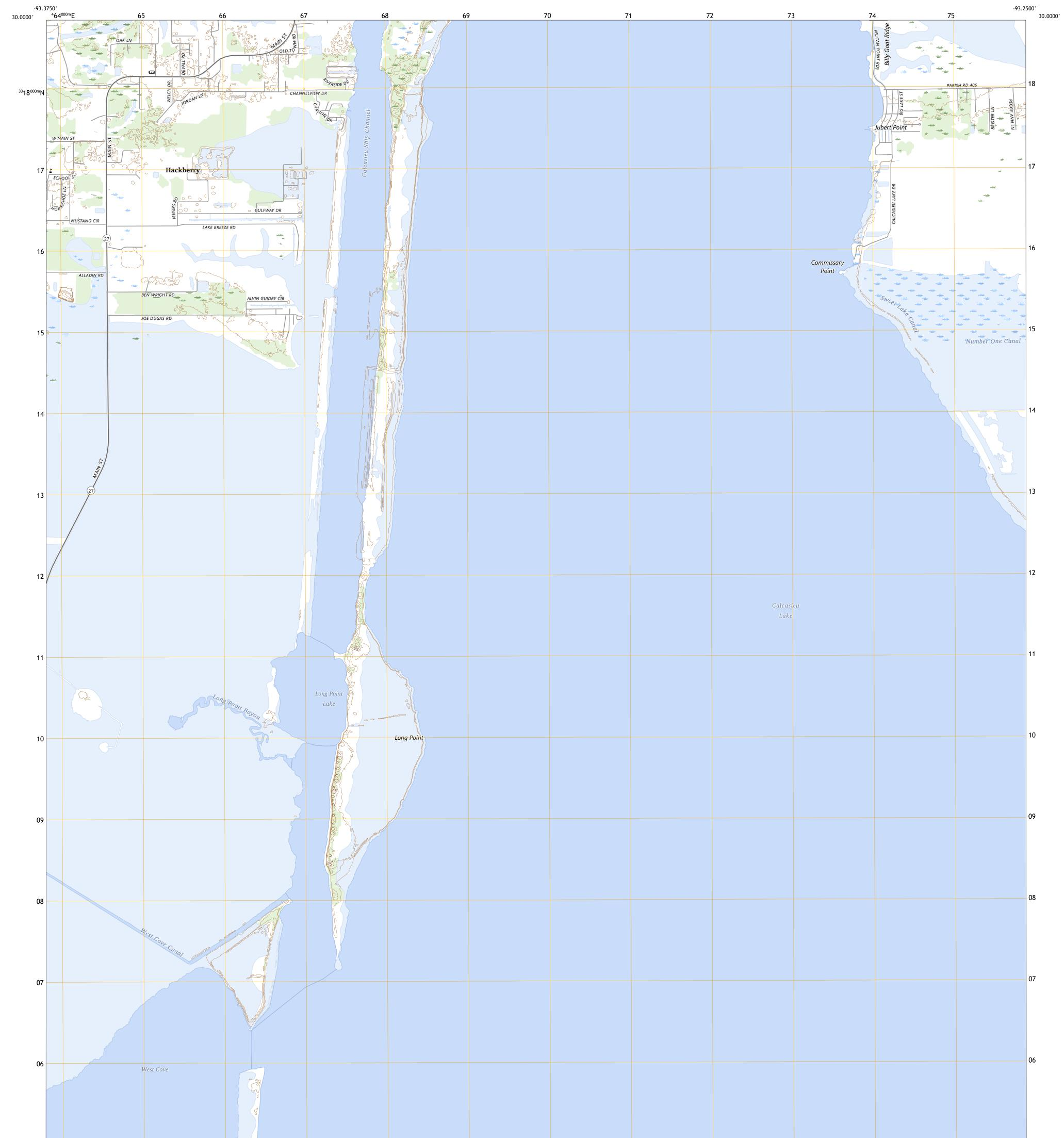
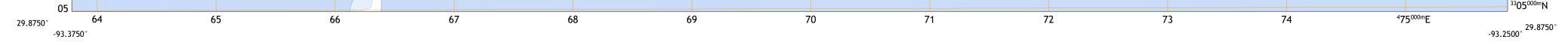


U.S. DEPARTMENT OF THE INTERIOR U.S. GEOLOGICAL SURVEY



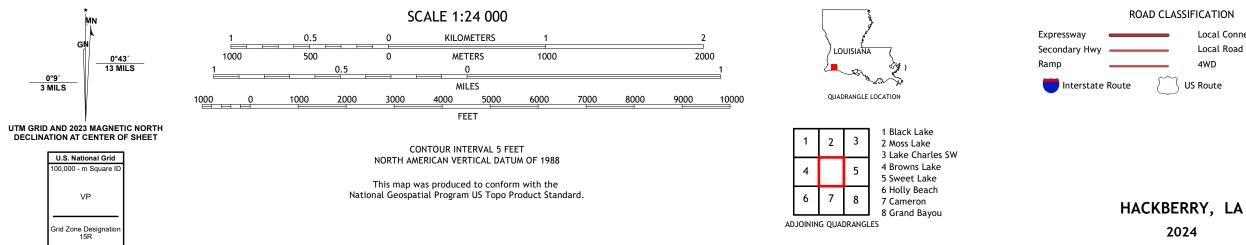






Produced by the United States Geological Survey North American Datum of 1983 (NAD83) World Geodetic System of 1984 (WGS84). Projection and 1 000-meter grid:Universal Transverse Mercator, Zone 15R This map is not a legal document. Boundaries may be generalized for this map scale. Private lands within government reservations may not be shown. Obtain permission before entering private lands.

Imagery......NAIP, July 2019 - July 2019 Roads......GNIS, 1980 - 2023 Hydrography......GNIS, 1980 - 2023 Hydrography......National Hydrography Dataset, 2013 - 2022 Contours.....National Elevation Dataset, 2018 Boundaries.....Multiple sources; see metadata file 2020 - 2022 Public Land Survey System......BLM, 2019 Wetlands.....BLM, 2019



ROAD CLASSIFICATION Local Connector Local Road Secondary Hwy 🗕 ____ 4WD _____ US Route State Route 🛑 Interstate Route

2024

