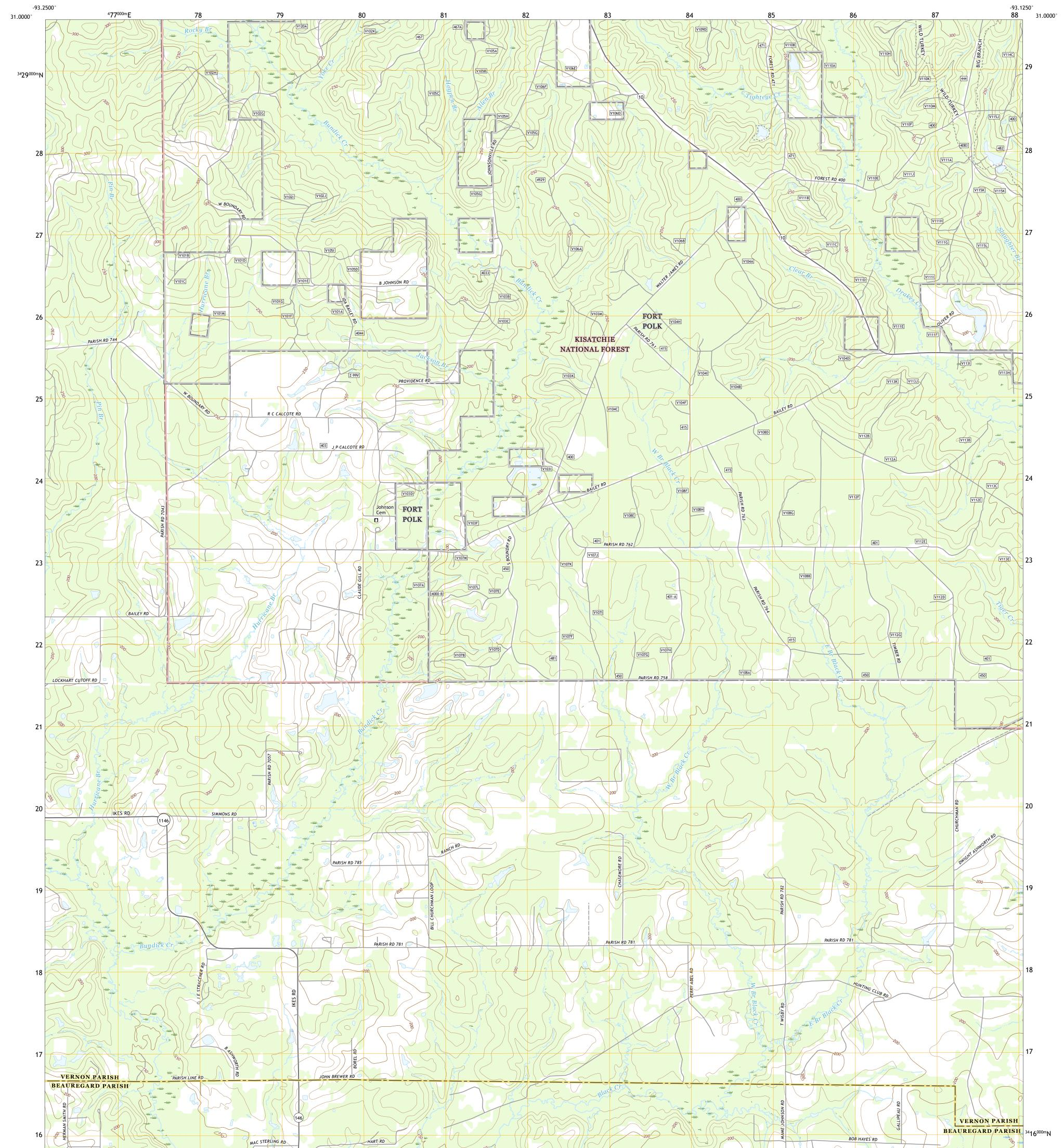



## U.S. DEPARTMENT OF THE INTERIOR U.S. GEOLOGICAL SURVEY



USEST SEPARCE USEST SEPARCE

HURRICANE BRANCH QUADRANGLE LOUISIANA 7.5-MINUTE SERIES





**Produced by the United States Geological Survey** North American Datum of 1983 (NAD83) World Geodetic System of 1984 (WGS84). Projection and 1 000-meter grid:Universal Transverse Mercator, Zone 15R This map is not a legal document. Boundaries may be generalized for this map scale. Private lands within government reservations may not be shown. Obtain permission before \_\_\_\_0°6′ \_\_\_\_2 MILS entering private lands. 

 Imagery.
 NAIP, July 2015 - October 2015

 Roads.
 U.S. Census Bureau, 2017

 Roads within US Forest Service Lands.
 FSTopo Data

 with limited Forest Service updates, 2017

 Names.
 GNIS, 1980 - 2016

 Hydrography.
 National Hydrography Dataset, 2002 - 2017

 Contours.
 Multiple sources; see metadata file 2017

 Public Land Survey System.
 BLM, 2015

 Wetlands.
 FWS National Wetlands Inventory 1981 - 1983

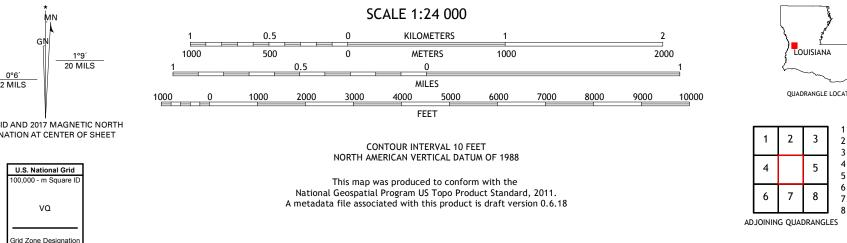
UTM GRID AND 2017 MAGNETIC NORTH DECLINATION AT CENTER OF SHEET

ÂМ К

GN

VQ

Grid Zone Designati 15R





OUISIANA

5

8

