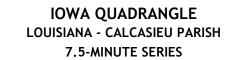
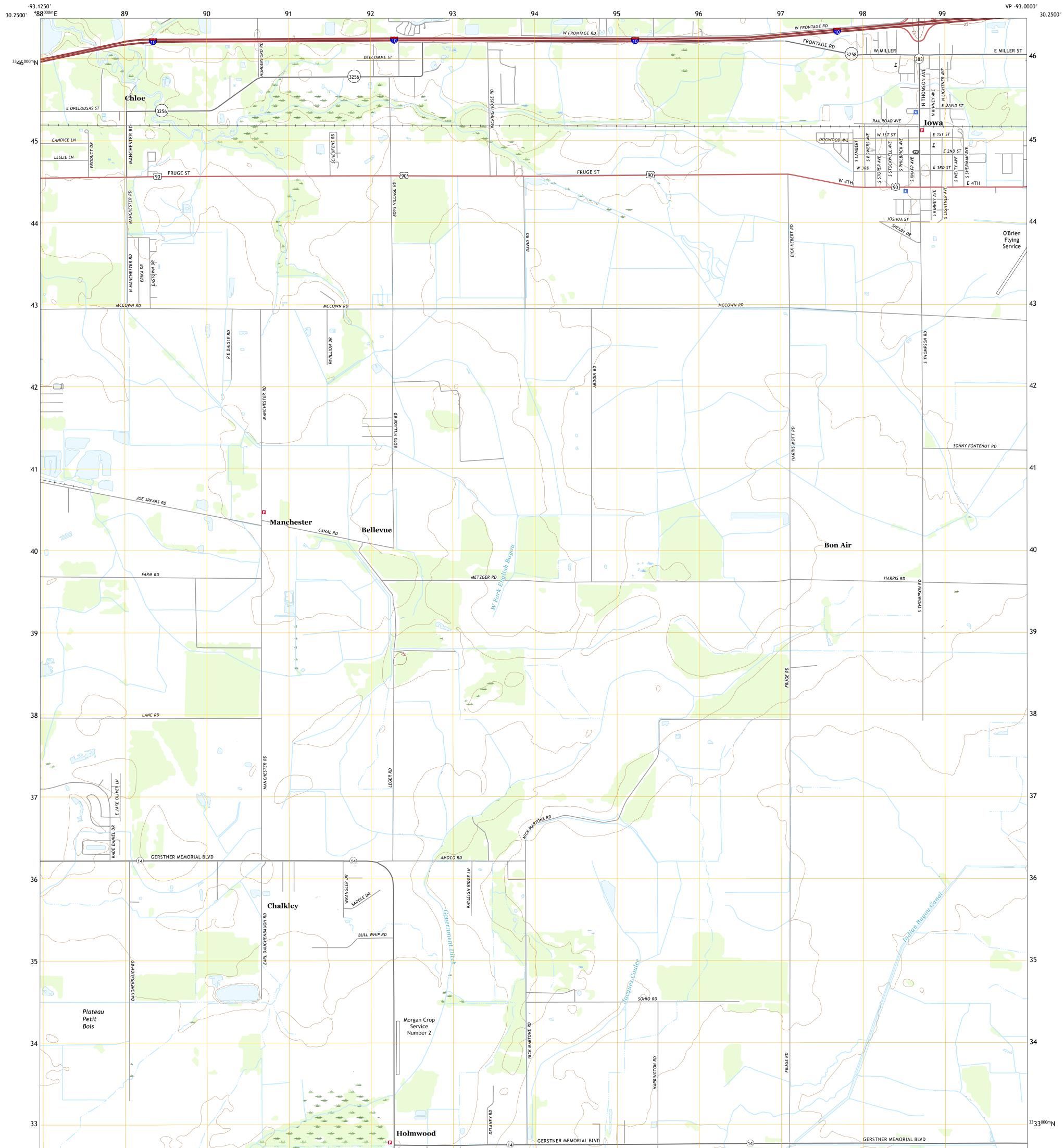
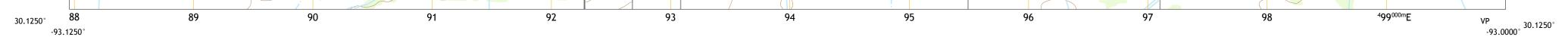


U.S. DEPARTMENT OF THE INTERIOR U.S. GEOLOGICAL SURVEY









Produced by the United States Geological Survey North American Datum of 1983 (NAD83) World Geodetic System of 1984 (WGS84). Projection and 1 000-meter grid:Universal Transverse Mercator, Zone 15R This map is not a legal document. Boundaries may be generalized for this map scale. Private lands within government reservations may not be shown. Obtain permission before entering private lands.

Imagery.... Roads..... Names.....NAIP, August 2015 - October 2015 U.S. Census Bureau, 2017GNIS, 1980 - 2018

 Names......GNN, 1980 - 2018

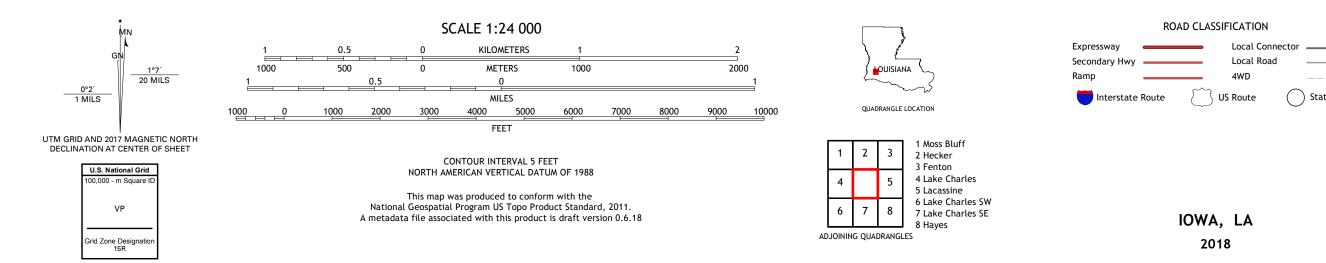
 Hydrography.....National Hydrography Dataset, 2002 - 2018

 Contours.....National Elevation Dataset, 2008

 Boundaries.....Multiple sources; see metadata file 2014 - 2016

 Public Land Survey System......BLM, 2015

 Wetlands.....FWS National Wetlands Inventory 1988



NSN. 7 6 4 3 0 1 6 3 6 9 0 3 5 NGA REF NO. US GS X 2 4 K 2 2 0 0 1

State Route