

3306000mN

-91.6250° 29.8750°

 $^{6}32^{000m}E$

22


Produced by the United States Geological Survey

North American Datum of 1983 (NAD83) World Geodetic System of 1984 (WGS84). Projection and 1 000-meter grid:Universal Transverse Mercator, Zone 15R

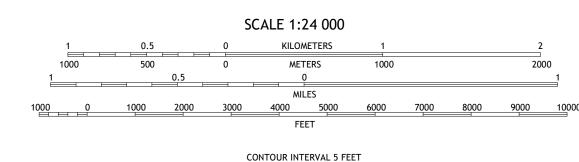
This map is not a legal document. Boundaries may be

29.8750°

-91.7500°

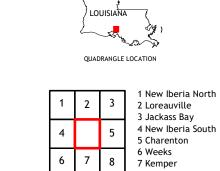


Grid Zone Designation 15R



NORTH AMERICAN VERTICAL DATUM OF 1988

This map was produced to conform with the National Geospatial Program US Topo Product Standard.



ADJOINING QUADRANGLES

8 Franklin

MORESI RD

Marguerite

