

KEMPER, LA

2020

31

 $^{6}32^{000m}E$


22

23

21

-91.7500°

 29.7500°



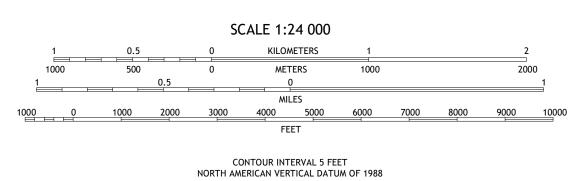
XP

XN

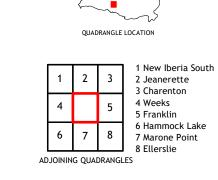
Grid Zone Designation

25

24



This map was produced to conform with the National Geospatial Program US Topo Product Standard, 2011. A metadata file associated with this product is draft version 0.6.18



30

-91.6250° 29.7500°