
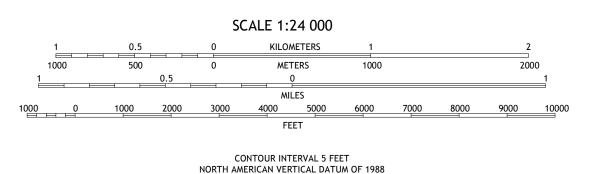


-92.1250°



Grid Zone Designati 15R



This map was produced to conform with the National Geospatial Program US Topo Product Standard, 2011.

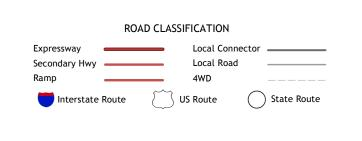
A metadata file associated with this product is draft version 0.6.18



ADJOINING QUADRANGLES

6 Leroy 7 Milton

8 Youngsville



30.2500°