


59

66

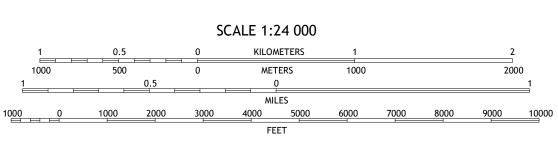
-89.5000°

29.5000°



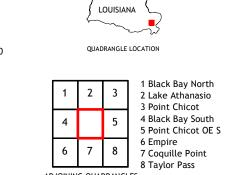
вт

Grid Zone Designatio 16R



CONTOURS NOT PRESENT BECAUSE AVAILABLE ELEVATION DATA DO NOT MEET ACCURACY REQUIREMENTS

This map was produced to conform with the National Geospatial Program US Topo Product Standard, 2011. A metadata file associated with this product is draft version 0.6.18



ADJOINING QUADRANGLES



²69^{000m}E

29.5000° -89.3750°