




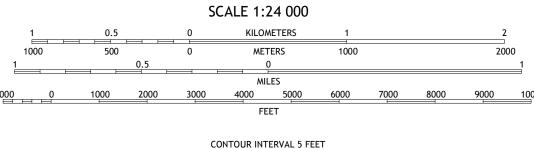
National

Produced by the United States Geological Survey

Public Land Survey System.....



Grid Zone Designati 15R

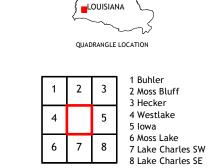


NORTH AMERICAN VERTICAL DATUM OF 1988

This map was produced to conform with the

National Geospatial Program US Topo Product Standard, 2011.

A metadata file associated with this product is draft version 0.6.18



ADJOINING QUADRANGLES

