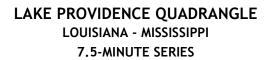
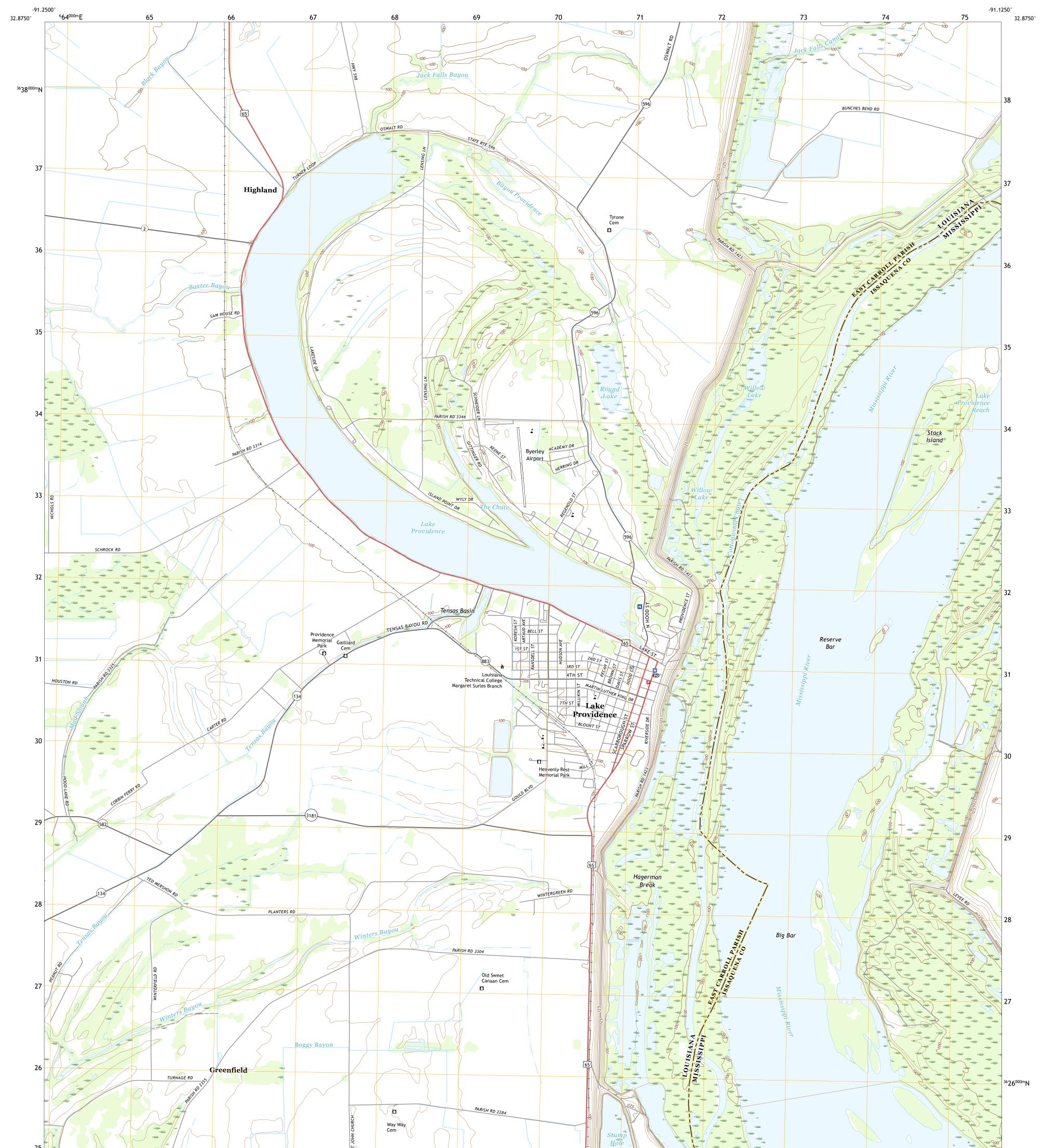


U.S. DEPARTMENT OF THE INTERIOR U.S. GEOLOGICAL SURVEY



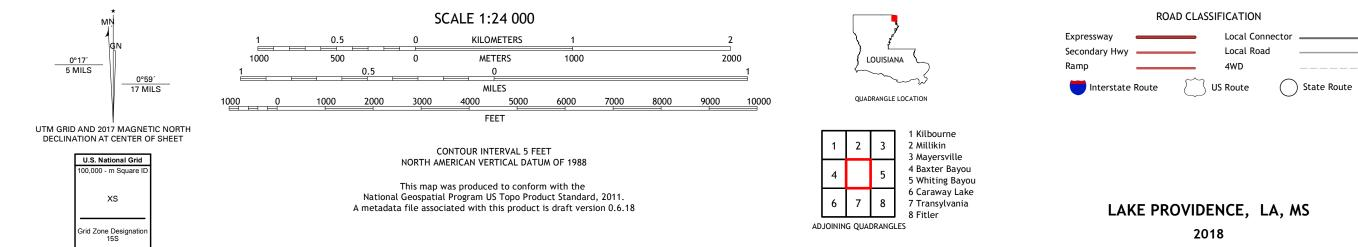






Produced by the United States Geological Survey North American Datum of 1983 (NAD83) World Geodetic System of 1984 (WGS84). Projection and 1 000-meter grid:Universal Transverse Mercator, Zone 15S This map is not a legal document. Boundaries may be generalized for this map scale. Private lands within government reservations may not be shown. Obtain permission before entering private lands.

Imagery.... Roads..... Names.....NAIP, May 2015 - October 2016 U.S. Census Bureau, 2017GNIS, 1980 - 2017 Names......GNN, 1980 - 2017 Hydrography.....GNN, 1980 - 2017 Contours.....National Hydrography Dataset, 2004 - 2018 Contours.....National Elevation Dataset, 2011 - 2013 Boundaries......Multiple sources; see metadata file 2014 - 2016 Public Land Survey System.......BLM, 2015 - 2017 Wetlands......FWS National Wetlands Inventory 1974 - 2006



NSN. 76430163524K24628
