
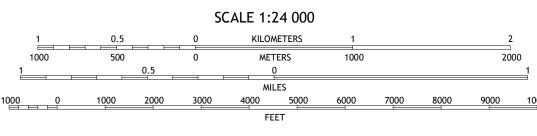


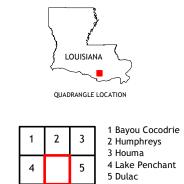
Produced by the United States Geological Survey
North American Datum of 1983 (NAD83)
World Geodetic System of 1984 (WGS84). Projection and
1 000-meter grid:Universal Transverse Mercator, Zone 15R



YN

Grid Zone Designatio 15R





ADJOINING QUADRANGLES

7 8 6 Lake Mechant 7 Bayou Sauveur 8 Lake Quitman

