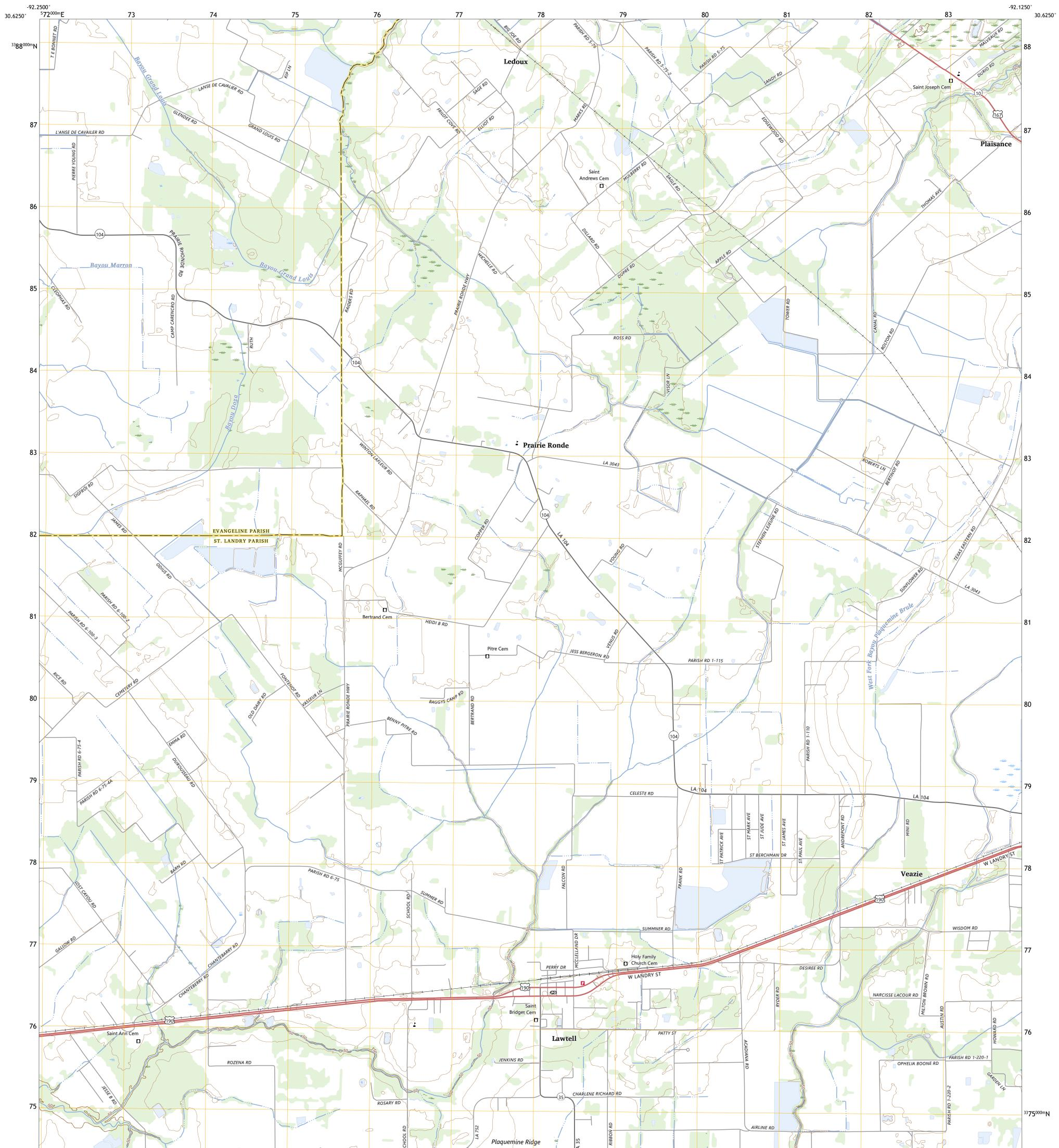
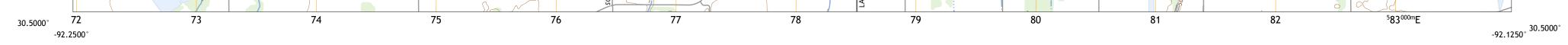


## U.S. DEPARTMENT OF THE INTERIOR U.S. GEOLOGICAL SURVEY



LAWTELL QUADRANGLE LOUISIANA 7.5-MINUTE SERIES





Produced by the United States Geological Survey North American Datum of 1983 (NAD83) World Geodetic System of 1984 (WGS84). Projection and 1 000-meter grid:Universal Transverse Mercator, Zone 15R This map is not a legal document. Boundaries may be generalized for this map scale. Private lands within government reservations may not be shown. Obtain permission before entering private lands.

Imagery.... Roads..... Names..... .....NAIP, September 2019 - September 2019 .....U.S. Census Bureau, 2015 - 2017 .....GNIS, 1980 - 2023 2023 2019 2022 2022 2019 1988 

 Hydrography
 National
 Hydrography
 Dataset, 2002 

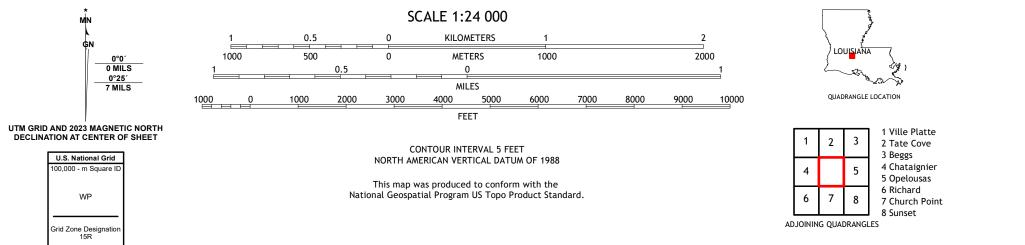
 Contours
 National
 Elevation
 Dataset,

 Boundaries
 Multiple
 sources; see
 metadata
 file
 2021 

 Public
 Land
 Survey
 System;
 BI

Public Land Survey System.......BLM, Wetlands......FWS National Wetlands Inventory 1981 -

WP





LAWTELL, LA

2024

