


⁵71 000mE

-92.2500° 31.6250°

31.6250°


-92.3750°



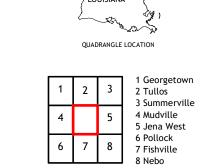
WR

WQ

Grid Zone Designation 15R



This map was produced to conform with the National Geospatial Program US Topo Product Standard.



ADJOINING QUADRANGLES