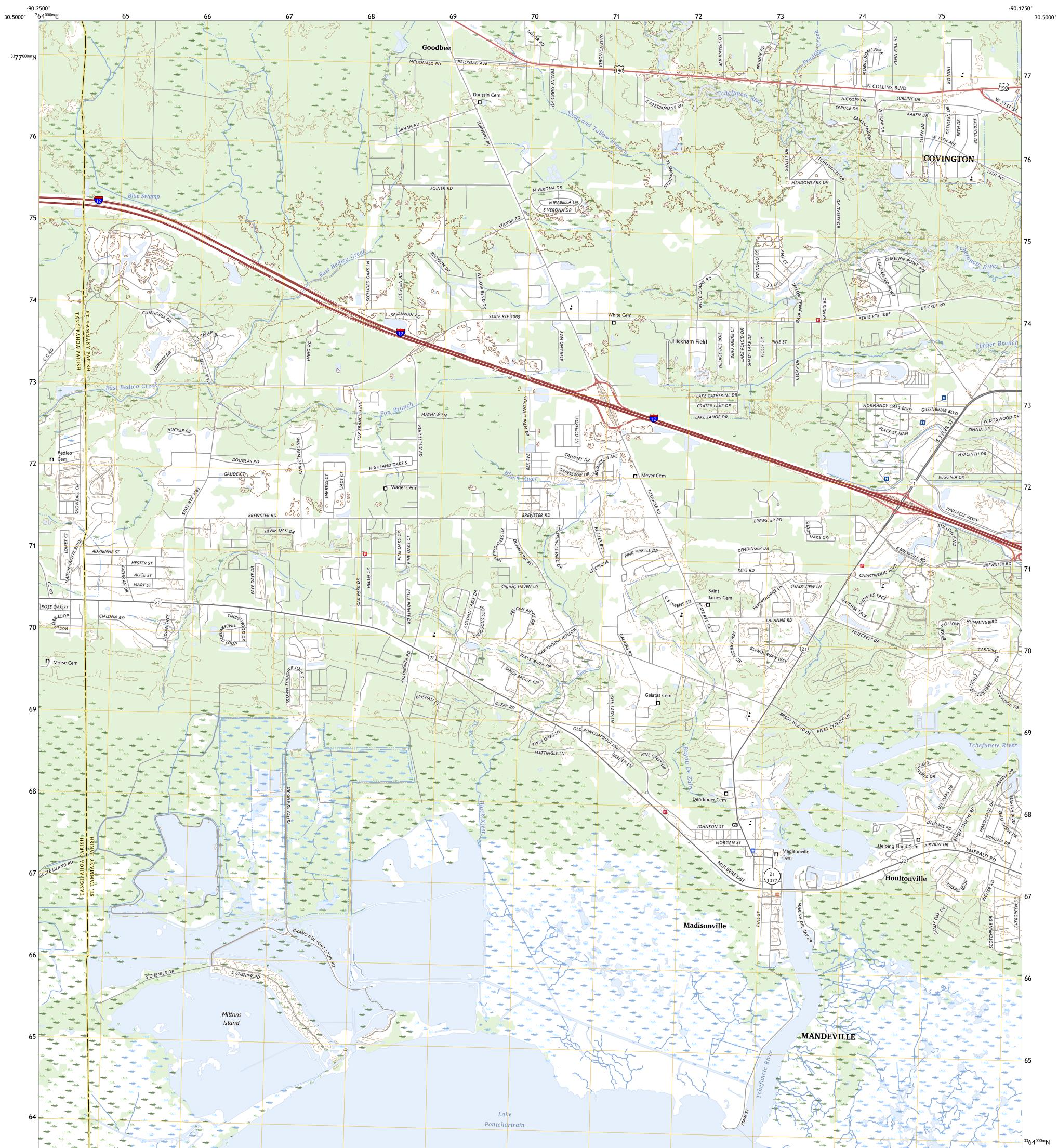



U.S. DEPARTMENT OF THE INTERIOR U.S. GEOLOGICAL SURVEY



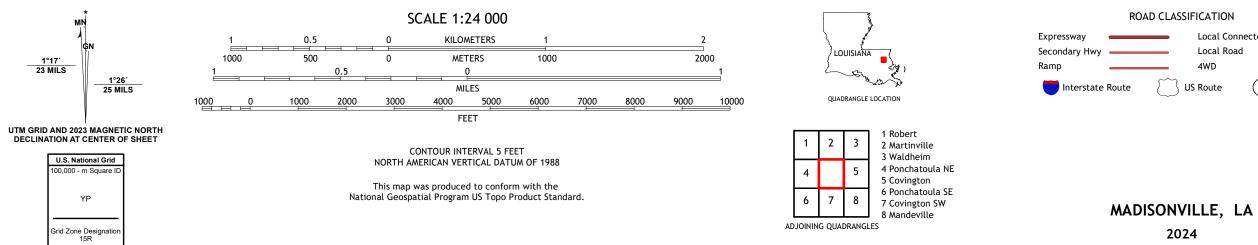
MADISONVILLE QUADRANGLE LOUISIANA 7.5-MINUTE SERIES





Produced by the United States Geological Survey North American Datum of 1983 (NAD83) World Geodetic System of 1984 (WGS84). Projection and 1 000-meter grid:Universal Transverse Mercator, Zone 15R This map is not a legal document. Boundaries may be generalized for this map scale. Private lands within government reservations may not be shown. Obtain permission before entering private lands.

lmagery..... Roads..... Names.....NAIP, July 2019 - July 2019U.S. Census Bureau, 2017GNIS, 1980 - 2023 Names......GNN, 1980 - 2023 Hydrography.....GNN, 1980 - 2023 Contours.....National Hydrography Dataset, 2006 - 2023 Boundaries.....Multiple sources; see metadata file 2021 - 2022 Public Land Survey System......BLM, 2019 Wetlands.....BLM, 2019





2024

