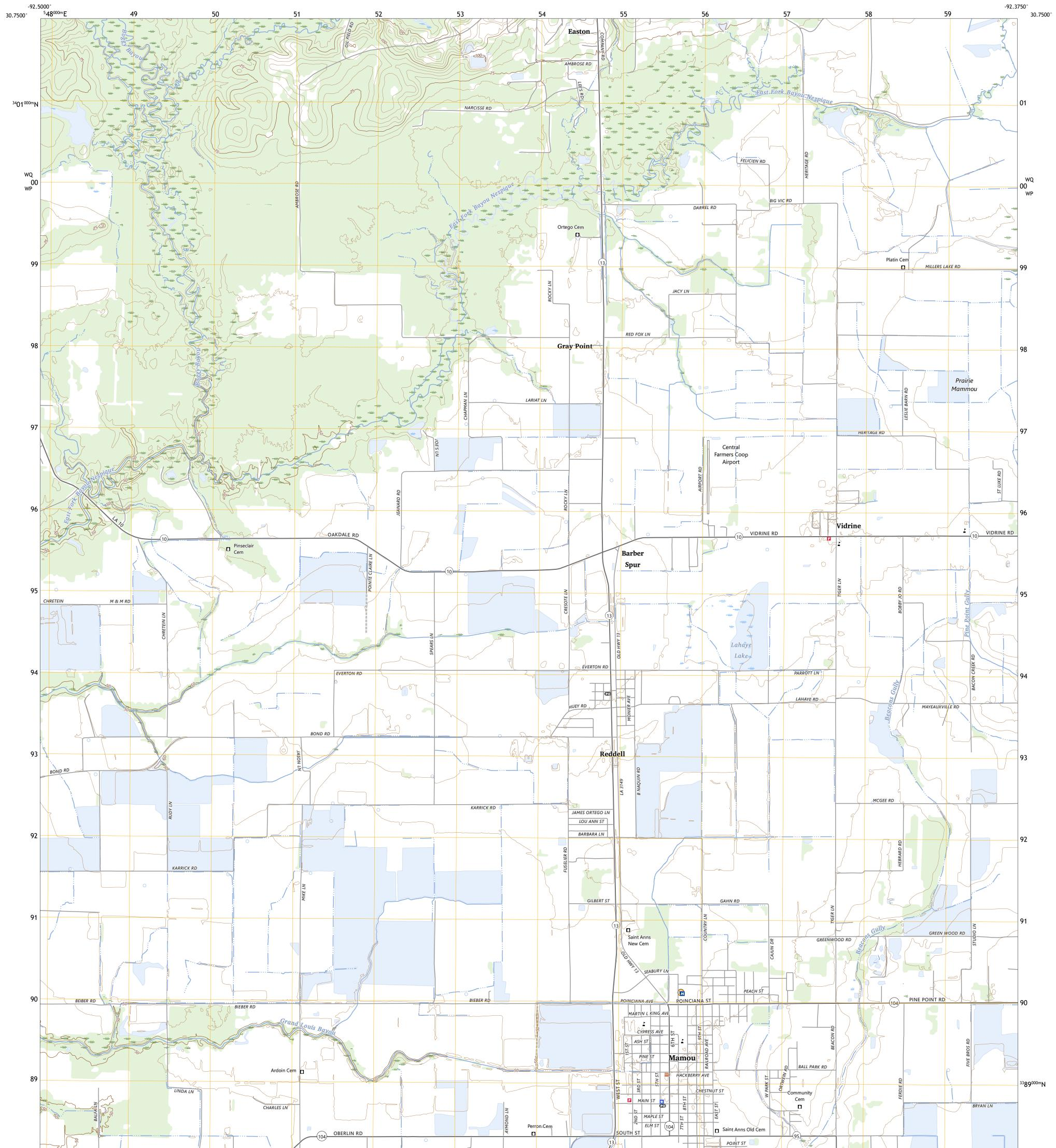



## U.S. DEPARTMENT OF THE INTERIOR U.S. GEOLOGICAL SURVEY



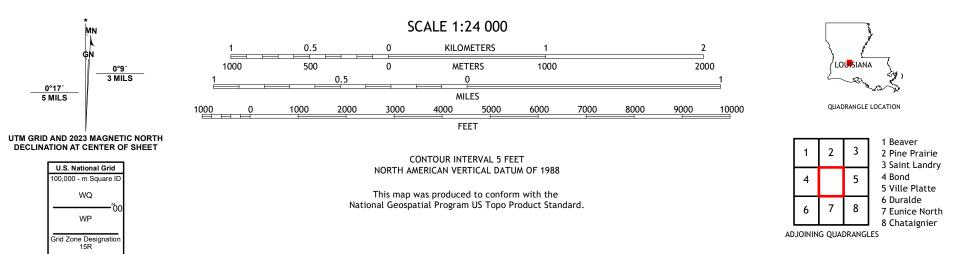
MAMOU QUADRANGLE LOUISIANA - EVANGELINE PARISH 7.5-MINUTE SERIES





Produced by the United States Geological Survey North American Datum of 1983 (NAD83) World Geodetic System of 1984 (WGS84). Projection and 1 000-meter grid:Universal Transverse Mercator, Zone 15R This map is not a legal document. Boundaries may be generalized for this map scale. Private lands within government reservations may not be shown. Obtain permission before entering private lands.

Imagery......NAIP, September 2019 - September 2019Roads......U.S. Census Bureau, 2015 - 2017Names......GNIS, 1980 - 2023Hydrography.....National Hydrography Dataset, 2005 - 2019Contours.....National Elevation Dataset, 2020Boundaries.....Multiple sources; see metadata file 2021 - 2022Public Land Survey System......BLM, 2019Wetlands.....FWS National Wetlands Inventory 1981 - 1982





MAMOU, LA

2024

