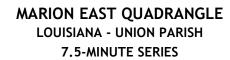
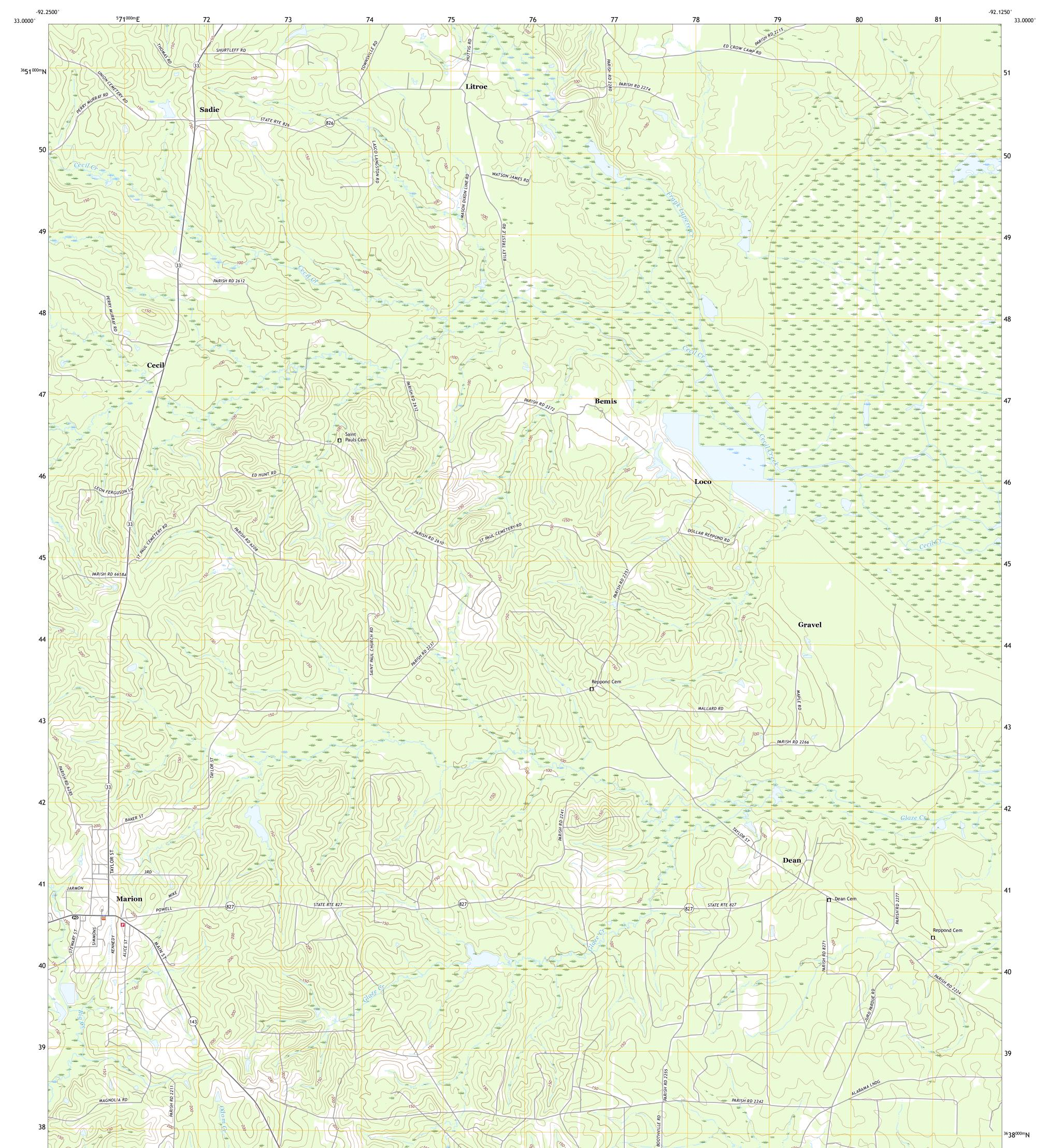


## U.S. DEPARTMENT OF THE INTERIOR U.S. GEOLOGICAL SURVEY



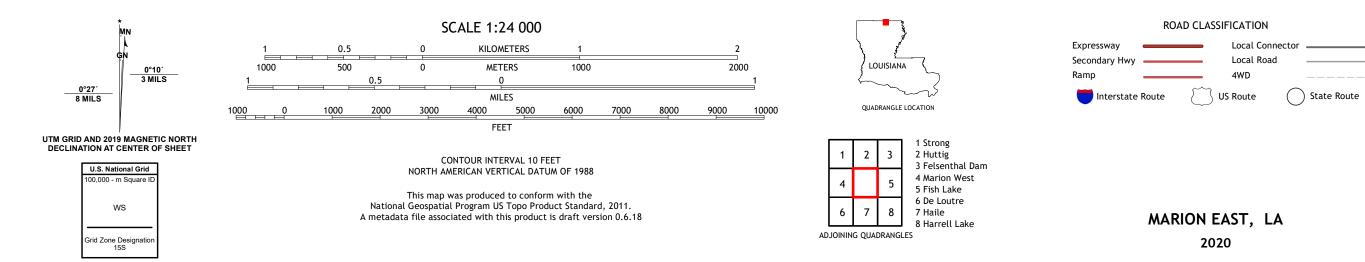






**Produced by the United States Geological Survey** North American Datum of 1983 (NAD83) World Geodetic System of 1984 (WGS84). Projection and 1 000-meter grid:Universal Transverse Mercator, Zone 15S This map is not a legal document. Boundaries may be generalized for this map scale. Private lands within government reservations may not be shown. Obtain permission before entering private lands.

ImageryNAIP,September2019RoadsU.S.CensusBureau,2017NamesGNIS, 1980 - 2020HydrographyNational Hydrography Dataset, 2006 - 2019ContoursNational Elevation Dataset, 2011 - 2018BoundariesMultiple sources; see metadata file 2018 - 2019PublicLandSurveySystemBLM, 2019WetlandsInventory2010



## NSN. 7 6 4 3 0 1 6 3 6 9 1 7 4 NGA REF NO. US GS X 2 4 K 2 7 7 2 6