




Produced by the United States Geological Survey

North American Datum of 1983 (NAD83) World Geodetic System of 1984 (WGS84). Projection and

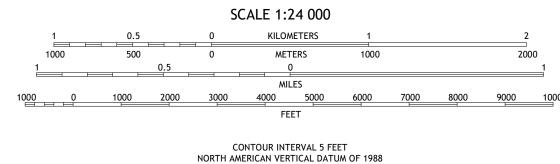
1 000-meter grid:Universal Transverse Mercator, Zone 15S



WS

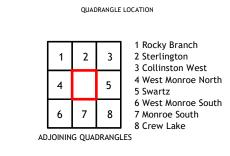
WR

Grid Zone Designati 15S



This map was produced to conform with the

National Geospatial Program US Topo Product Standard.



Secondary Hwy

Interstate Route

ROAD CLASSIFICATION

US Route

2024

Local Road

State Route

4WD