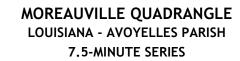
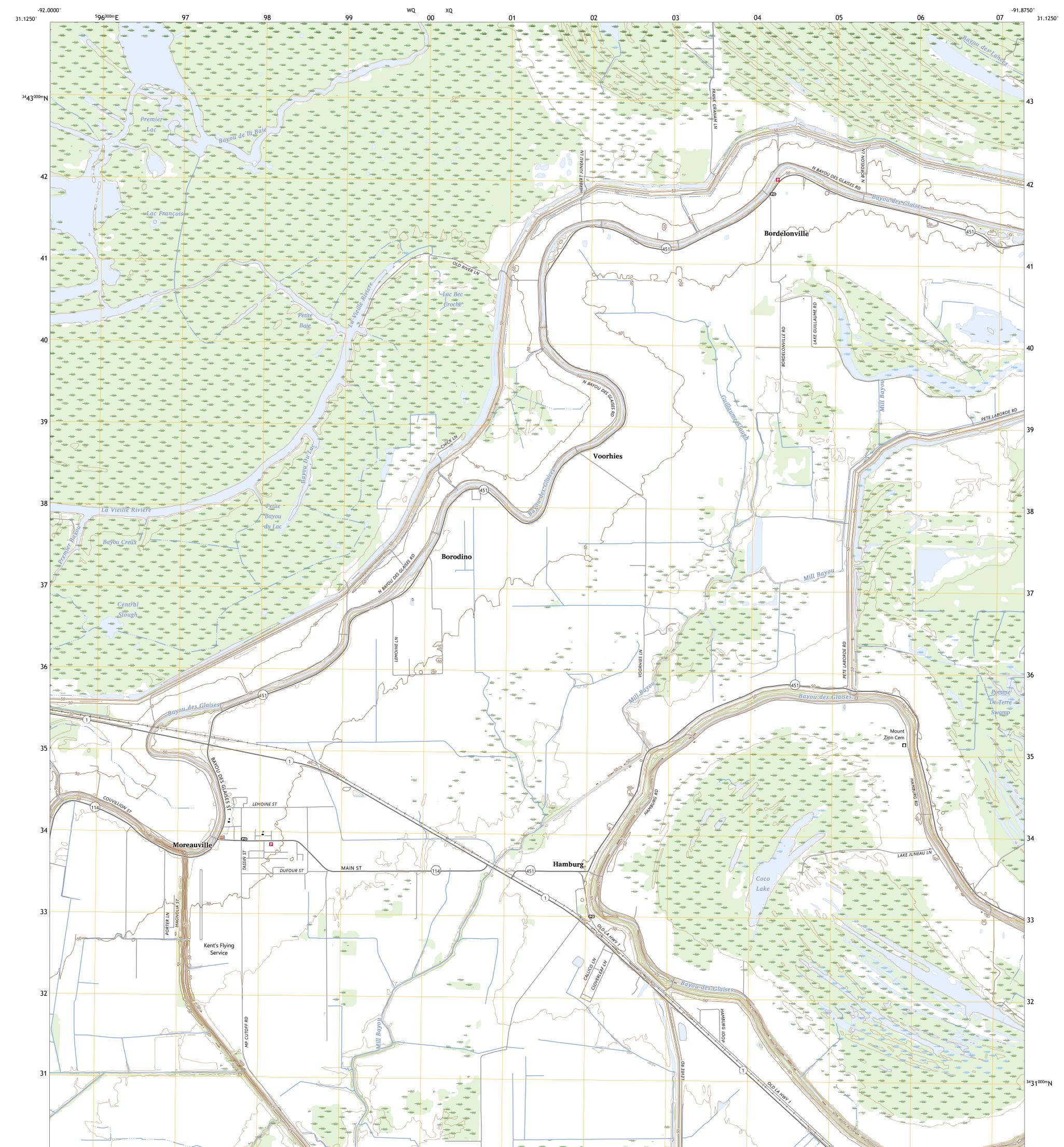


## U.S. DEPARTMENT OF THE INTERIOR U.S. GEOLOGICAL SURVEY



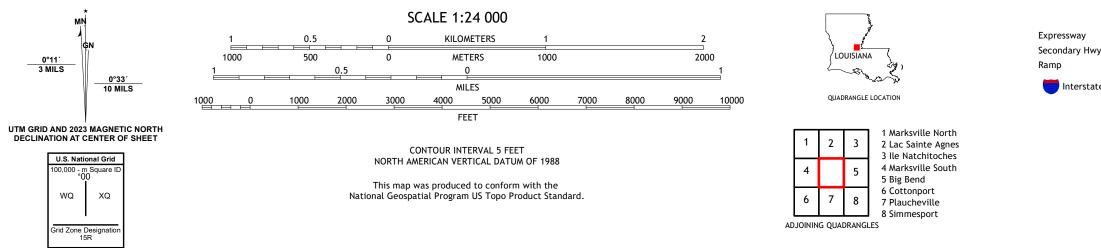






Produced by the United States Geological Survey North American Datum of 1983 (NAD83) World Geodetic System of 1984 (WGS84). Projection and 1 000-meter grid:Universal Transverse Mercator, Zone 15R This map is not a legal document. Boundaries may be generalized for this map scale. Private lands within government reservations may not be shown. Obtain permission before entering private lands.

Imagery......NAIP, July 2019 - September 2019 Roads......U.S. Census Bureau, 2015 - 2017 Names......GNIS, 1980 - 2023 Hydrography......GNIS, 1980 - 2023 Contours.....National Hydrography Dataset, 2002 - 2023 Contours.....National Elevation Dataset, 2022 Boundaries.....Multiple sources; see metadata file 2021 - 2022 Public Land Survey System......BLM, 2019 Wetlands......BLM, 2013



 Expressway
 Local Connector

 Secondary Hwy
 Local Road

 Ramp
 4WD

 Interstate Route
 US Route
 State Route

MOREAUVILLE, LA

2024

