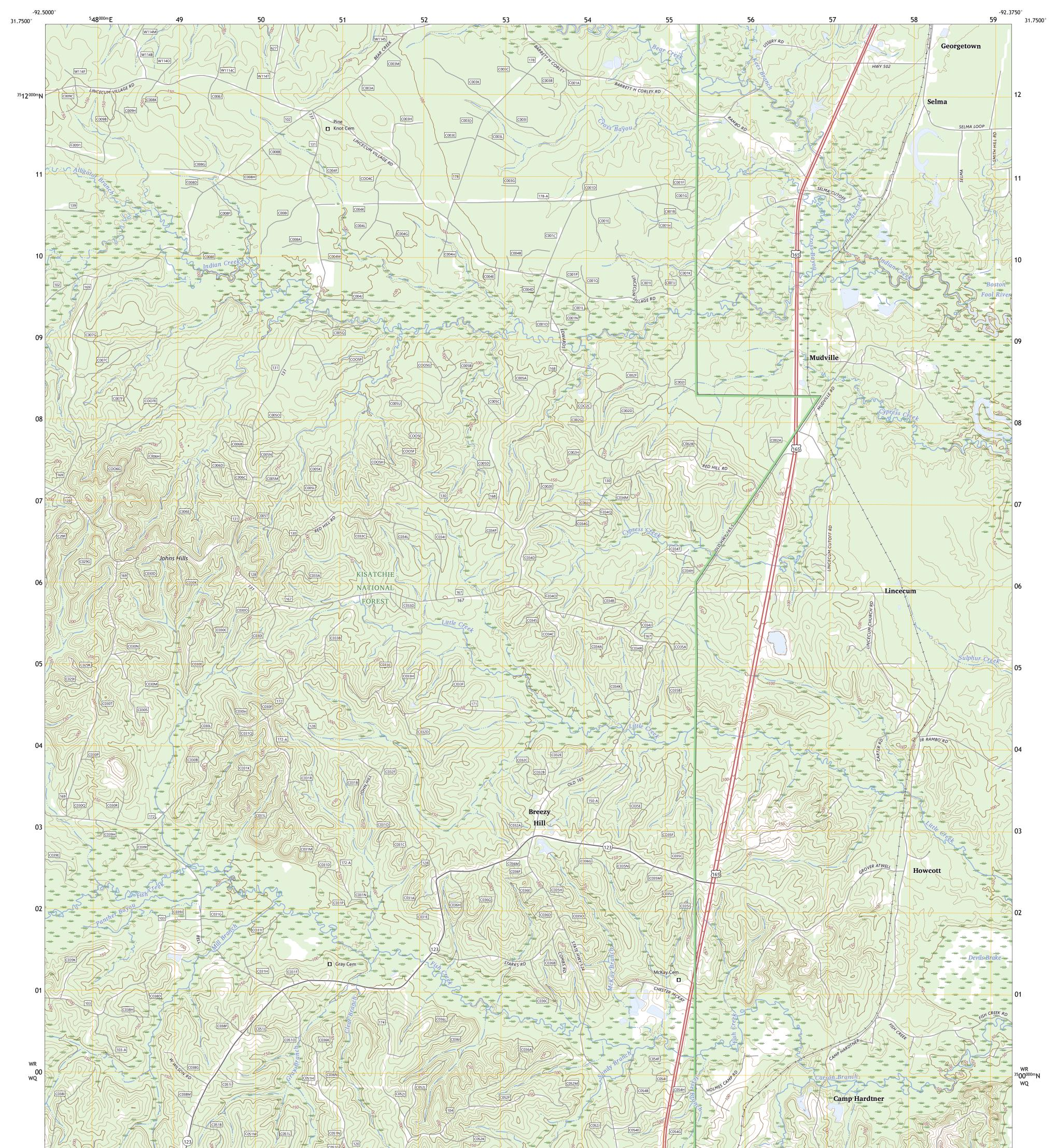


U.S. DEPARTMENT OF THE INTERIOR U.S. GEOLOGICAL SURVEY



USEST SEPARCE USEST SEPARCE

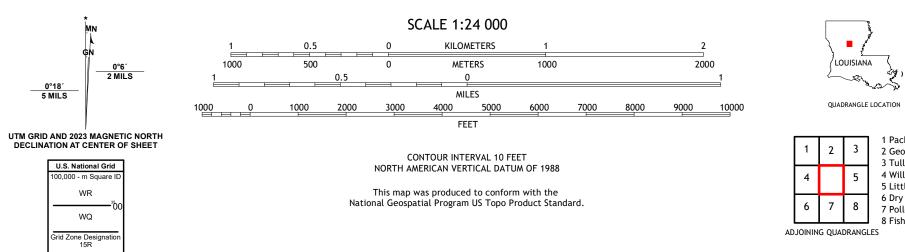
MUDVILLE QUADRANGLE LOUISIANA - GRANT PARISH 7.5-MINUTE SERIES






Produced by the United States Geological Survey North American Datum of 1983 (NAD83) World Geodetic System of 1984 (WGS84). Projection and 1 000-meter grid:Universal Transverse Mercator, Zone 15R This map is not a legal document. Boundaries may be generalized for this map scale. Private lands within government reservations may not be shown. Obtain permission before entering private lands.

Imagery......NAIP, July 2019 - September 2019 Roads......U.S. Census Bureau, 2015 - 2017 Roads within US Forest Service Lands.......FSTopo Data with limited Forest Service updates, 2013 - 2017 Names.......GNIS, 1980 - 2023 Hydrography......Sational Hydrography Dataset, 2002 - 2018 Contours......National Elevation Dataset, 2021 Boundaries......Multiple sources; see metadata file 2017 - 2022 Public Land Survey System.......BLM, 2019 Wetlands......FWS National Wetlands Inventory 1974



ROAD CLASSIFICATION



Check with local Forest Service unit for current travel conditions and restrictions.



1 Packton

4 Williana 5 Little Creek

6 Dry Prong 7 Pollock 8 Fishville

2 Georgetown 3 Tullos

