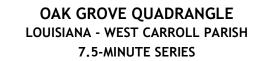
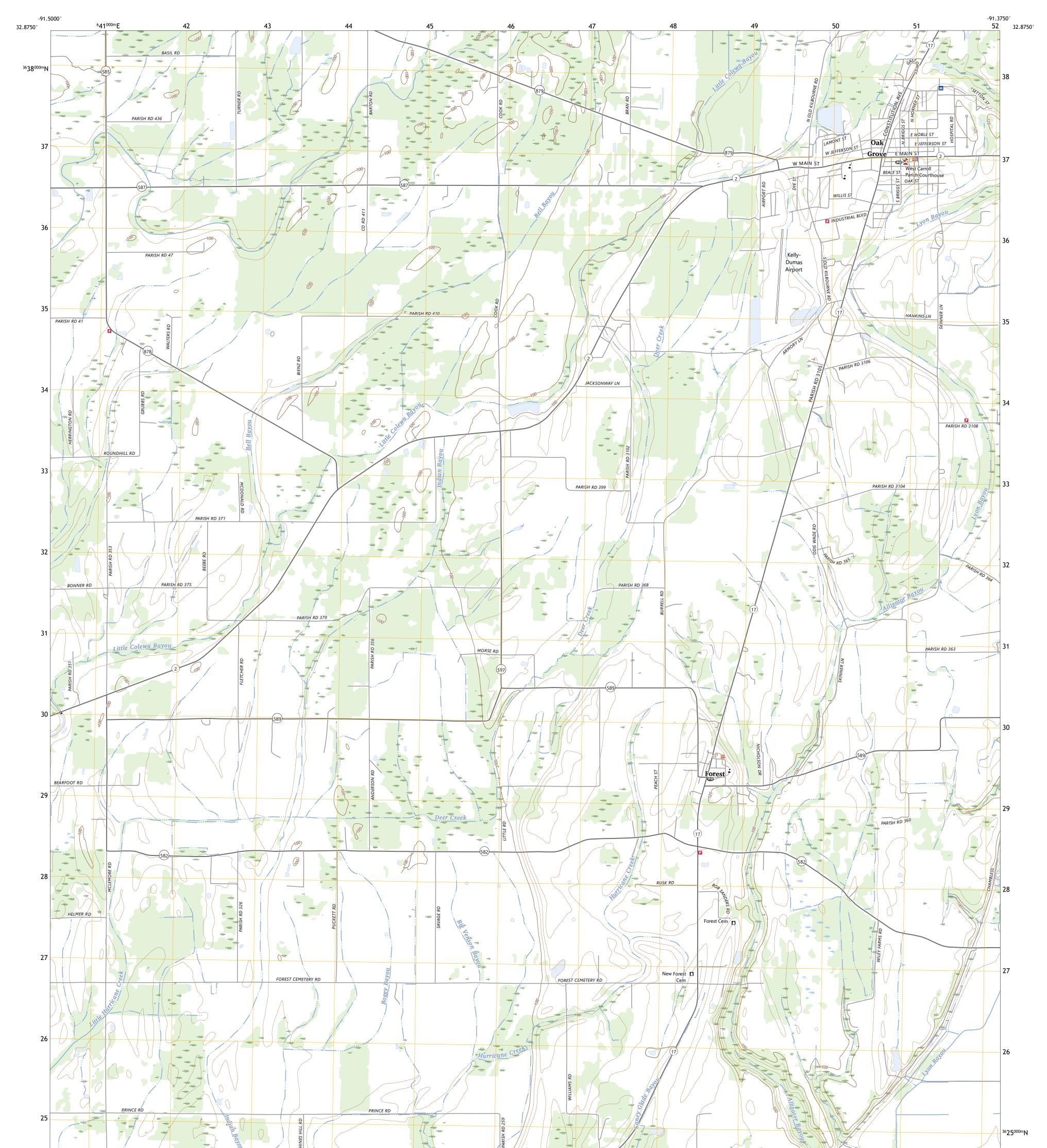
Science for a changing world U.S. DEPARTMENT OF THE INTERIOR

U.S. GEOLOGICAL SURVEY

The National Map US Topo







Produced by the United States Geological Survey North American Datum of 1983 (NAD83) World Geodetic System of 1984 (WGS84). Projection and 1 000-meter grid:Universal Transverse Mercator, Zone 15S This map is not a legal document. Boundaries may be generalized for this map scale. Private lands within government reservations may not be shown. Obtain permission before entering private lands.

Imagery.... Roads..... Names.....NAIP, July 2019 - July 2019U.S. Census Bureau, 2015 - 2017GNIS, 2008 - 2023

 Names......GNN, 2008 - 2023

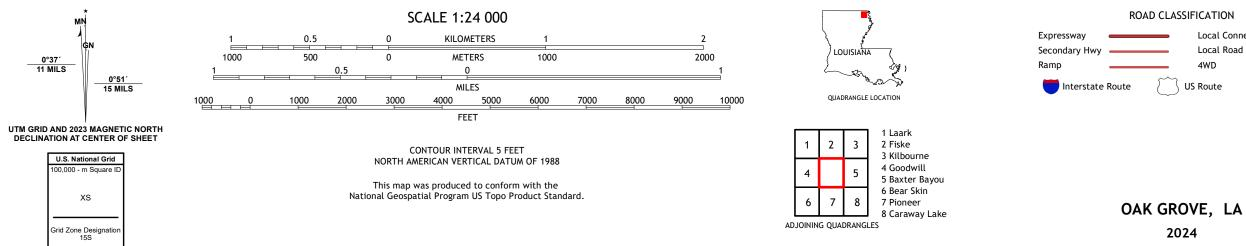
 Hydrography.....National Hydrography Dataset, 2007 - 2022

 Contours......National Elevation Dataset, 2011

 Boundaries......Multiple sources; see metadata file 2021 - 2022

 Public Land Survey System......BLM, 2019

 Wetlands......FWS National Wetlands Inventory 1974 - 1976





2024

