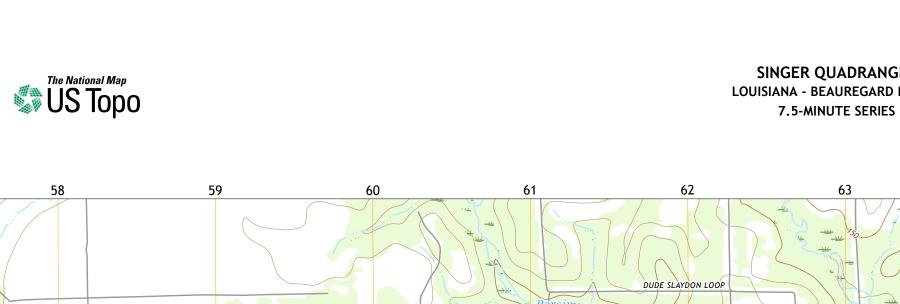
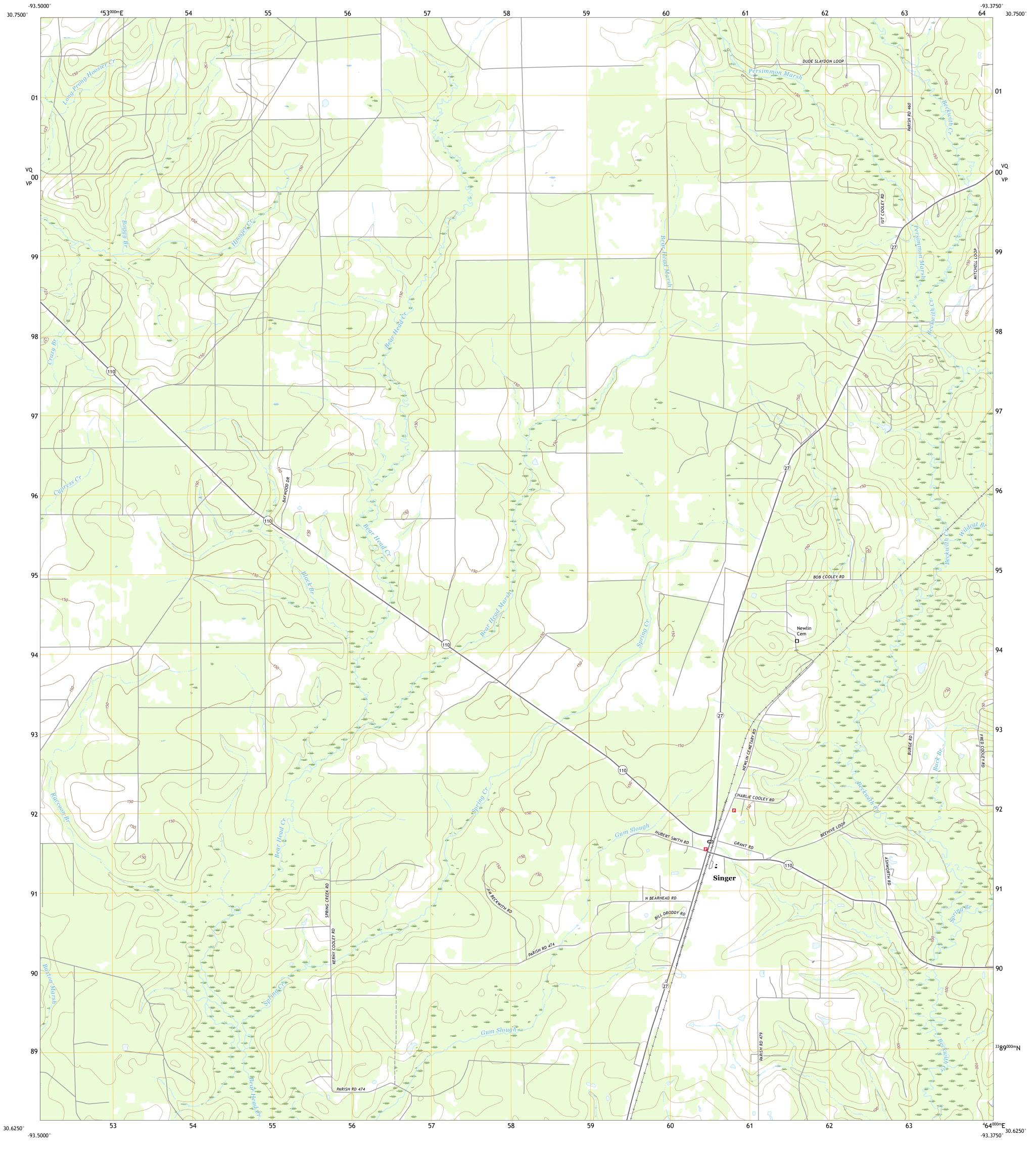

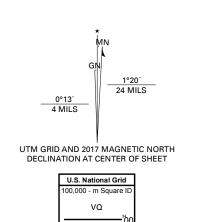
-93.5000°



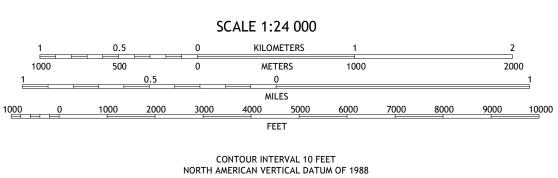




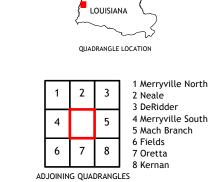


VP

Grid Zone Designation 15R



This map was produced to conform with the National Geospatial Program US Topo Product Standard, 2011. A metadata file associated with this product is draft version 0.6.18





2018