




Produced by the United States Geological Survey
North American Datum of 1983 (NAD83)
World Geodetic System of 1984 (WGS84). Projection and
1 000-meter grid:Universal Transverse Mercator, Zone 15S

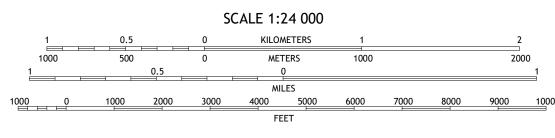
This map is not a legal document. Boundaries may be generalized for this map scale. Private lands within government reservations may not be shown. Obtain permission before

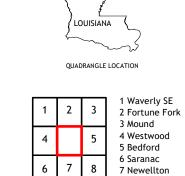
entering private lands.



U.S. National Grid 100,000 - m Square ID

Grid Zone Designation





ADJOINING QUADRANGLES

8 Grand Gulf

