


North American Datum of 1983 (NAD83) World Geodetic System of 1984 (WGS84). Projection and 1 000-meter grid:Universal Transverse Mercator, Zone 16R This map is not a legal document. Boundaries may be generalized for this map scale. Private lands within government reservations may not be shown. Obtain permission before entering private lands. Imagery..... Roads...... Names..... Hydrography..... Contours.....Multip

...FWS National Wetlands Inventory 1988 - 2009

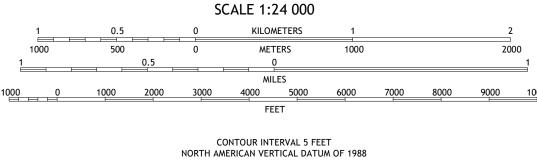
Produced by the United States Geological Survey

Wetlands....

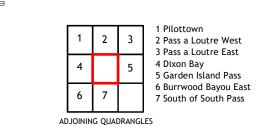


U.S. National Grid 100,000 - m Square ID

Grid Zone Designation



This map was produced to conform with the National Geospatial Program US Topo Product Standard.



QUADRANGLE LOCATION

ROAD CLASSIFICATION

US Route

Secondary Hwy -

Interstate Route

Ramp

Local Road

4WD