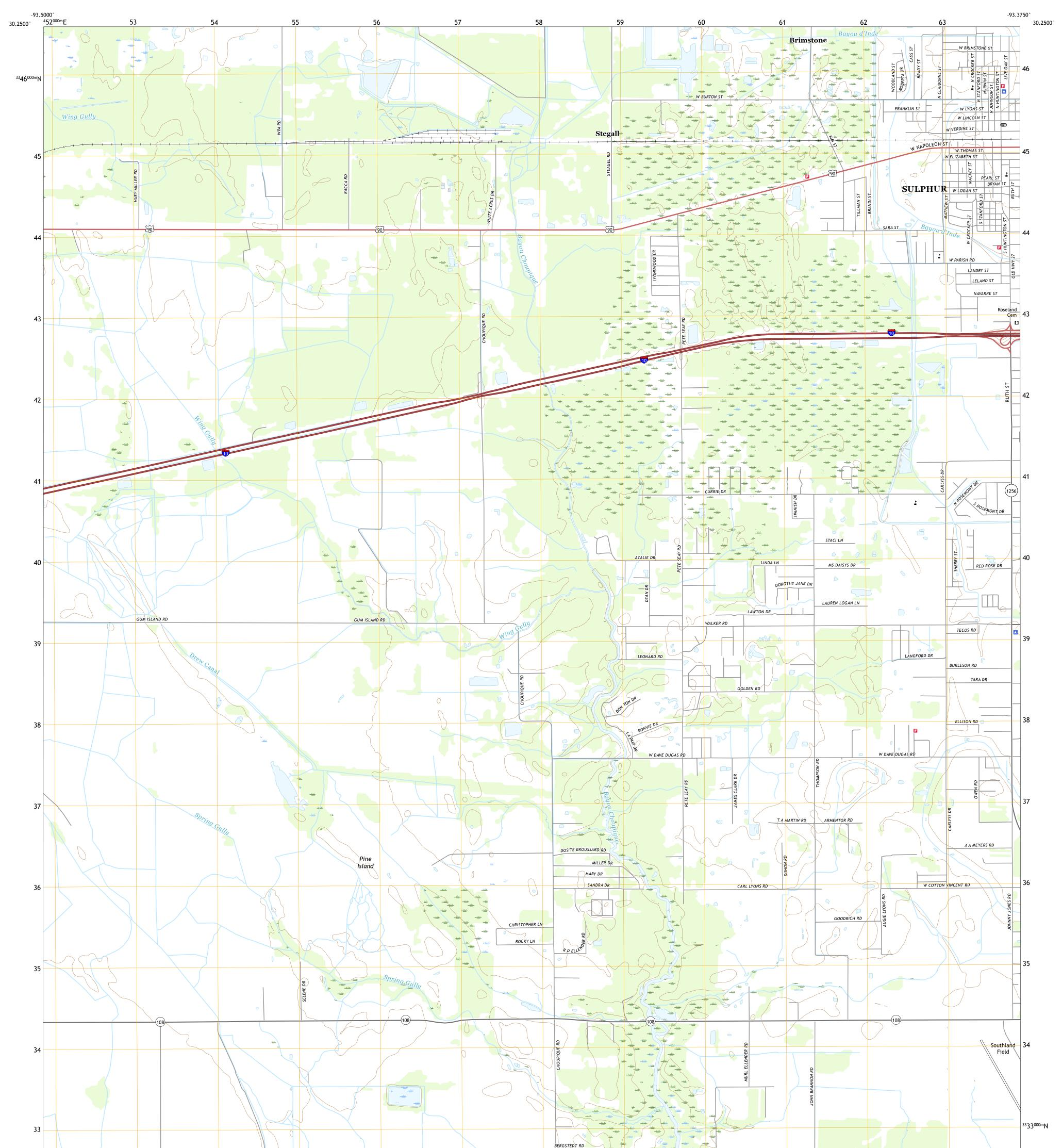



U.S. DEPARTMENT OF THE INTERIOR U.S. GEOLOGICAL SURVEY



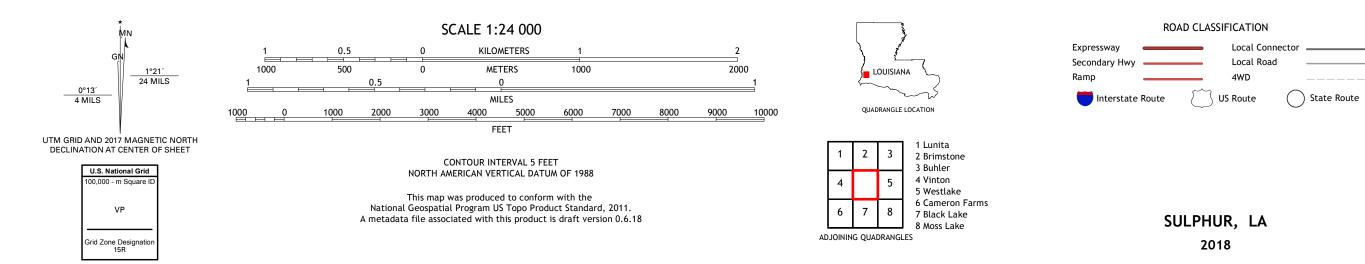
SULPHUR QUADRANGLE LOUISIANA - CALCASIEU PARISH 7.5-MINUTE SERIES





Produced by the United States Geological Survey North American Datum of 1983 (NAD83) World Geodetic System of 1984 (WGS84). Projection and 1 000-meter grid:Universal Transverse Mercator, Zone 15R This map is not a legal document. Boundaries may be generalized for this map scale. Private lands within government reservations may not be shown. Obtain permission before entering private lands.

ImageryNAIP, August 2015 - October 2015RoadsU.S. CensusBureau, 2017NamesGNIS, 1980 - 2016HydrographyNational Hydrography Dataset, 2006 - 2017ContoursNational Elevation Dataset, 2008BoundariesMultiple sources; see metadata file 2014 - 2016Public Land Survey SystemBLM, 2015WetlandsInventory1988



NSN. 7 6 4 3 0 1 6 3 6 9 3 9 5 NGA REF NO. US GS X 2 4 K 4 3 6 8 2