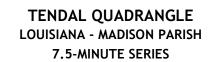
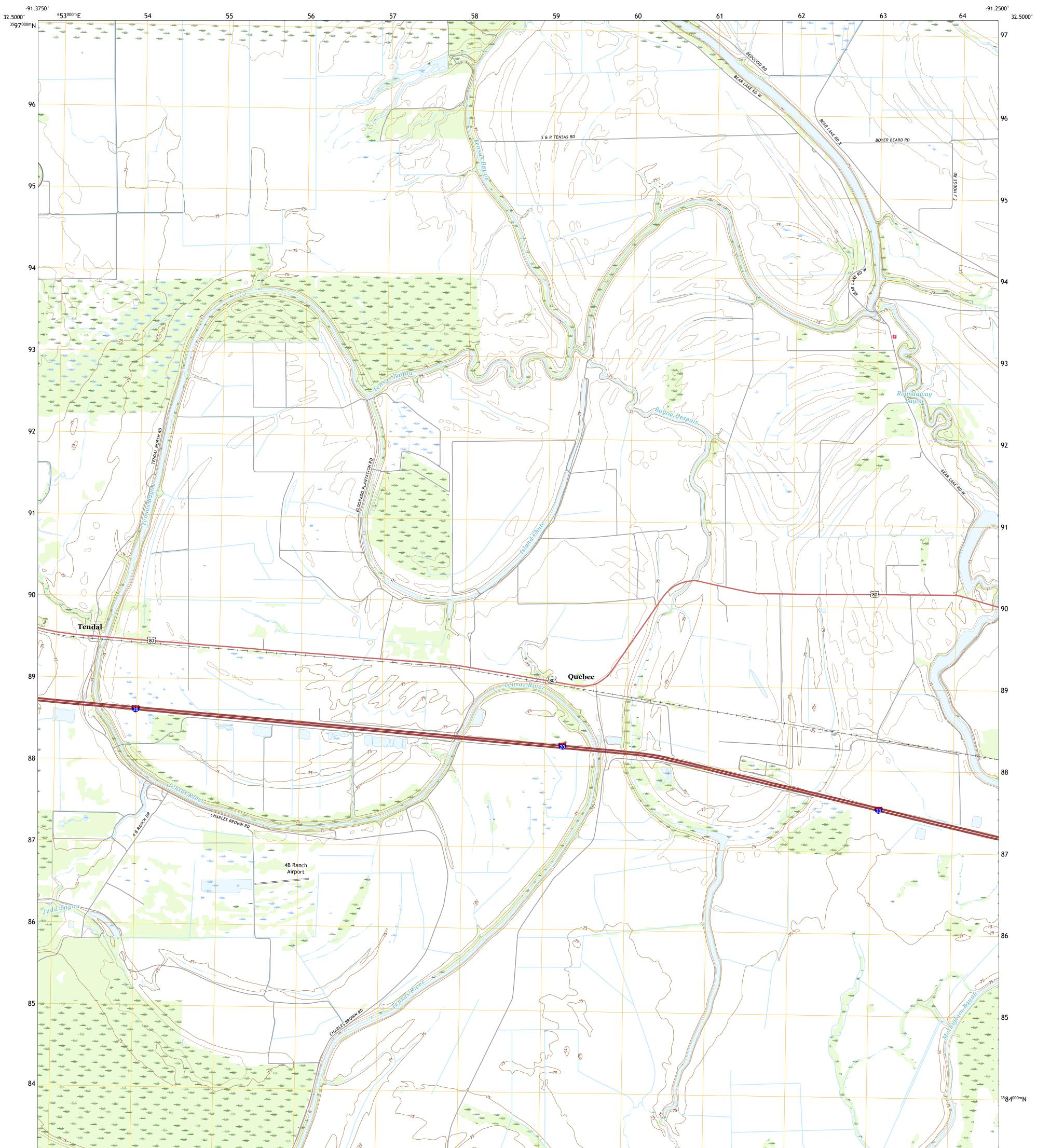


## U.S. DEPARTMENT OF THE INTERIOR U.S. GEOLOGICAL SURVEY









Produced by the United States Geological Survey North American Datum of 1983 (NAD83) World Geodetic System of 1984 (WGS84). Projection and 1 000-meter grid:Universal Transverse Mercator, Zone 15S This map is not a legal document. Boundaries may be generalized for this map scale. Private lands within government reservations may not be shown. Obtain permission before entering private lands.

 Imagery......NAIP, July 2019 - September 2019

 Roads......NAIP, July 2019 - September 2019

 Roads.......National U.S. Census Bureau, 2017

 Names.......GNIS, 1980 - 2000

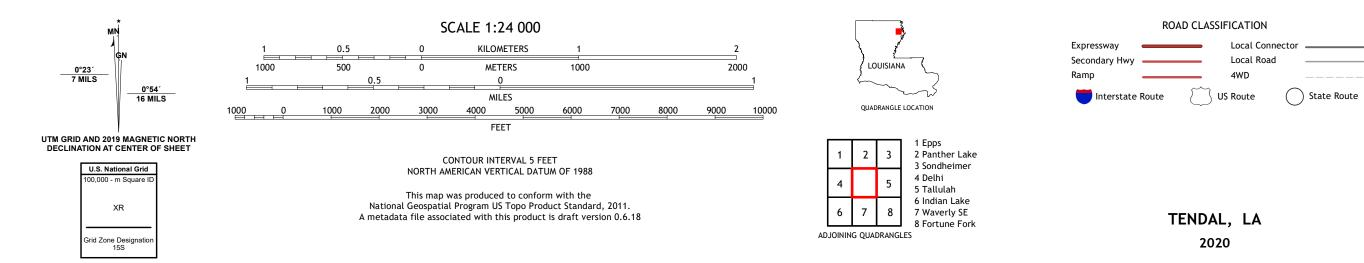
 Hydrography.......Sational Hydrography Dataset, 2006 - 2019

 Contours......National Elevation Dataset, 2011

 Boundaries......Multiple sources; see metadata file 2018 - 2019

 Public Land Survey System.......BLM, 2019

 Wetlands......FWS National Wetlands Inventory 1974 - 2013



## NSN. 7 6 4 3 0 1 6 3 6 9 4 0 8 NGA REF NO. US GSX24K44546