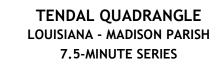
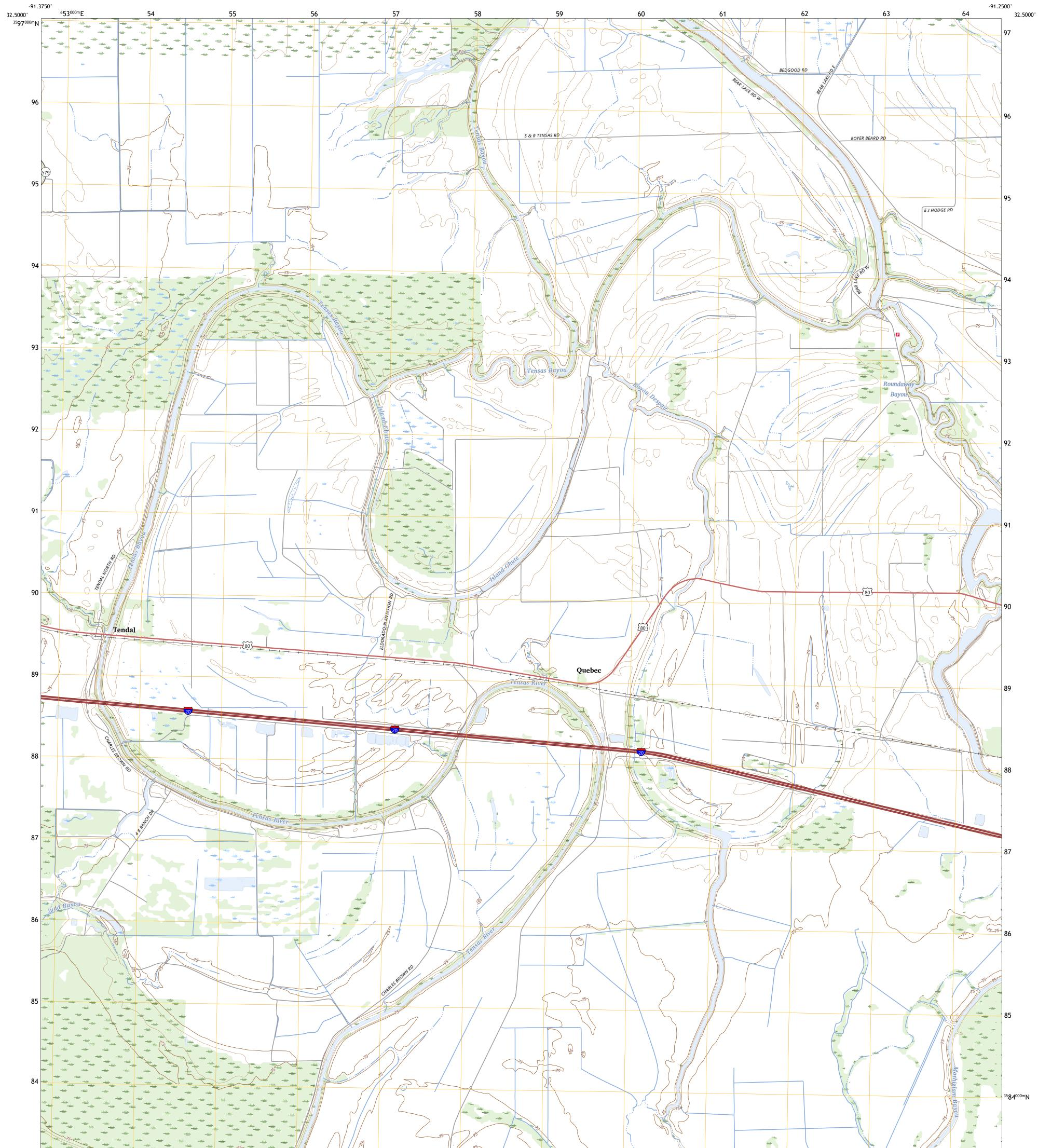
Science for a changing world

U.S. DEPARTMENT OF THE INTERIOR U.S. GEOLOGICAL SURVEY

## The National Map US Topo

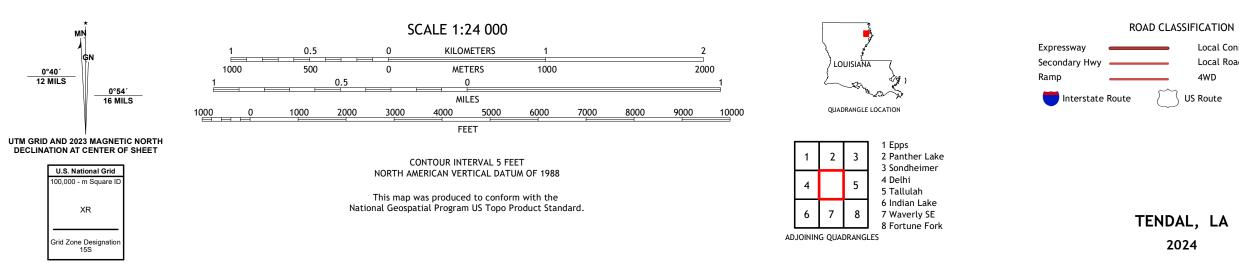






Produced by the United States Geological Survey North American Datum of 1983 (NAD83) World Geodetic System of 1984 (WGS84). Projection and 1 000-meter grid:Universal Transverse Mercator, Zone 15S This map is not a legal document. Boundaries may be generalized for this map scale. Private lands within government reservations may not be shown. Obtain permission before entering private lands.

Imagery......NAIP, July 2019 - September 2019 Roads......U.S. Census Bureau, 2017 Names......GNIS, 1980 - 2022 Hydrography......National Hydrography Dataset, 2006 - 2023 Contours.....National Elevation Dataset, 2011 Boundaries.....Multiple sources; see metadata file 2020 - 2022 Public Land Survey System......BLM, 2019 Wetlands......BLM, 2013





Local Connector

State Route

Local Road

4WD