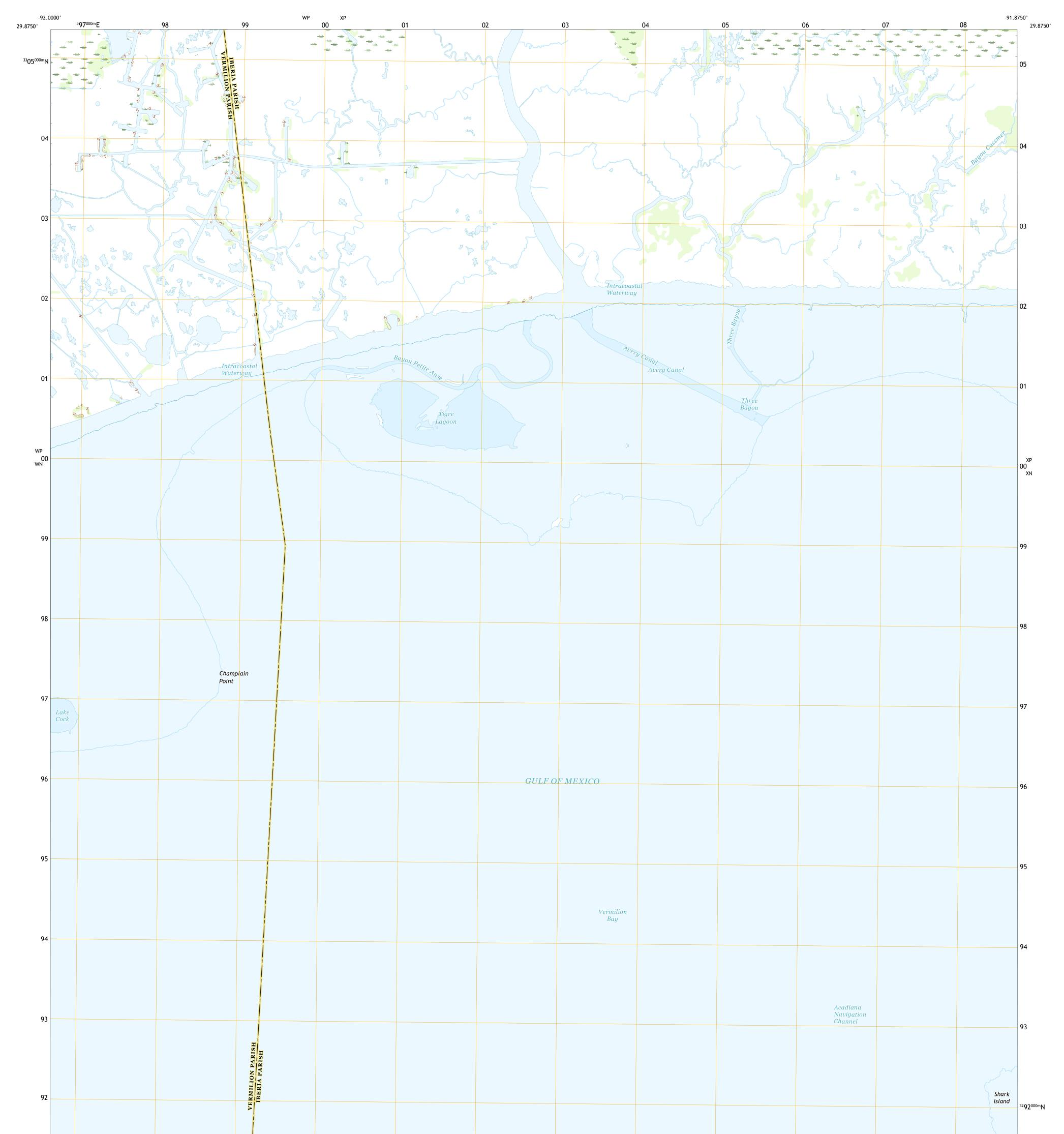



U.S. DEPARTMENT OF THE INTERIOR U.S. GEOLOGICAL SURVEY



TIGRE LAGOON QUADRANGLE LOUISIANA 7.5-MINUTE SERIES





Produced by the United States Geological Survey North American Datum of 1983 (NAD83) World Geodetic System of 1984 (WGS84). Projection and 1 000-meter grid:Universal Transverse Mercator, Zone 15R This map is not a legal document. Boundaries may be generalized for this map scale. Private lands within government reservations may not be shown. Obtain permission before entering private lands.

Imagery.... Roads..... Names.....NAIP, April 2015 - October 2015 U.S. Census Bureau, Not AvailableGNIS, 1980 - 2017

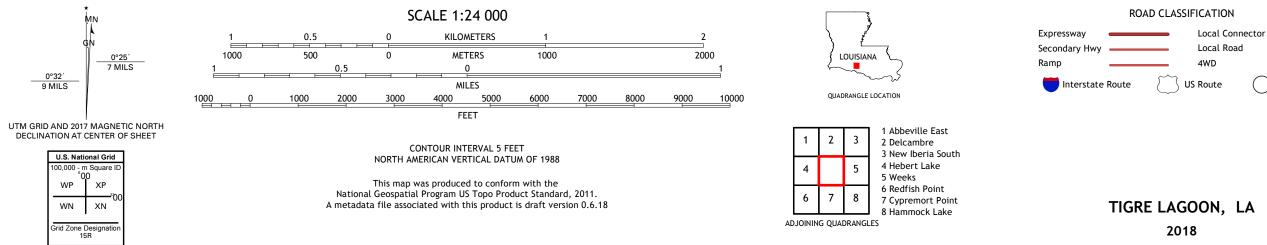
 National
 Hydrography
 Dataset, 2005 - 2018

 Contours
 National
 Elevation
 Dataset, 2013

 Boundaries
 Multiple
 sources; see
 metadata
 file
 2014 - 2016

 Public
 Land
 Survey
 System
 BLM, 2015

 Wetlands
 Inventory
 1988



Local Connector ____ State Route