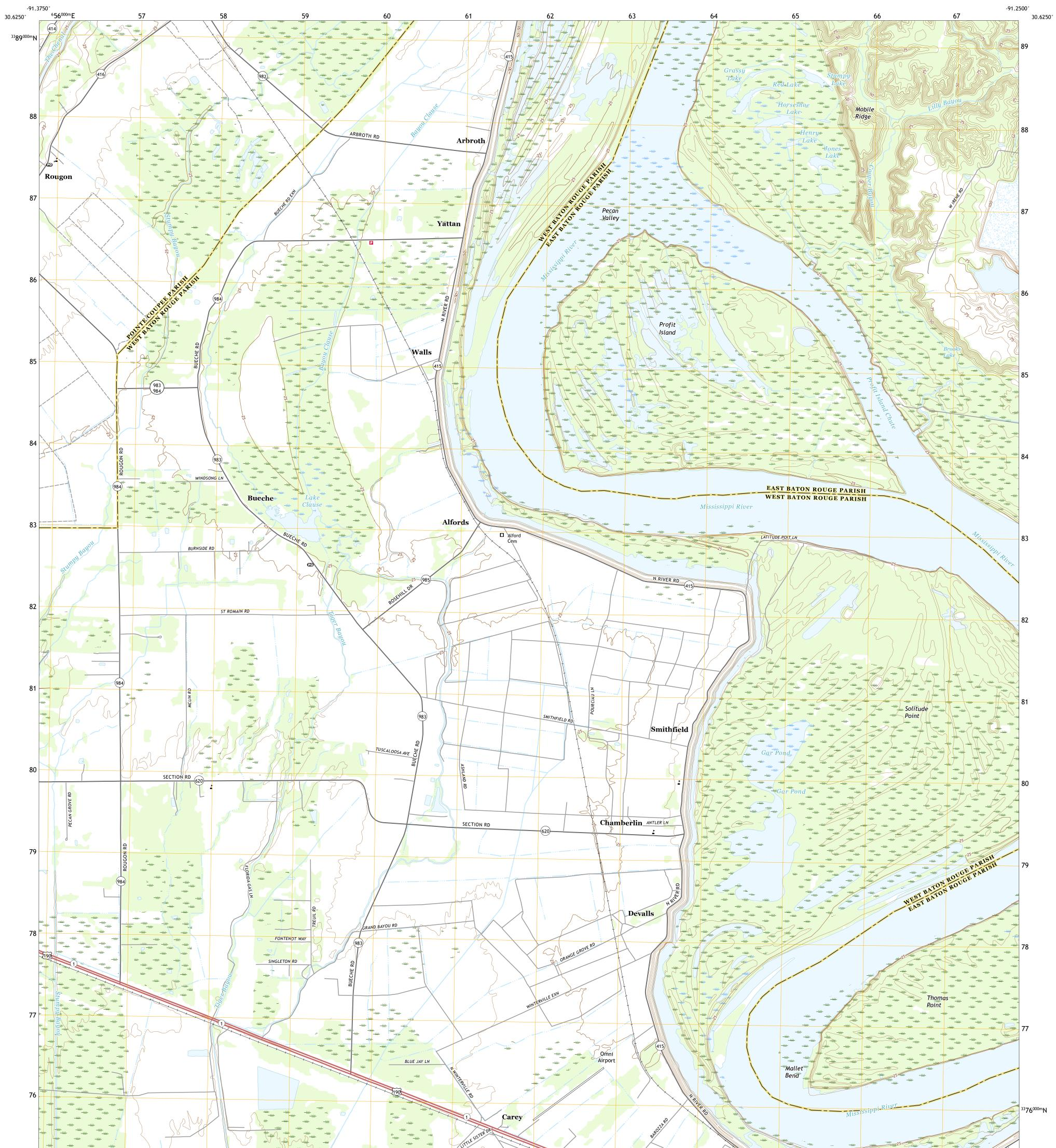
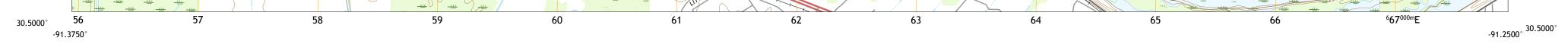


U.S. DEPARTMENT OF THE INTERIOR U.S. GEOLOGICAL SURVEY



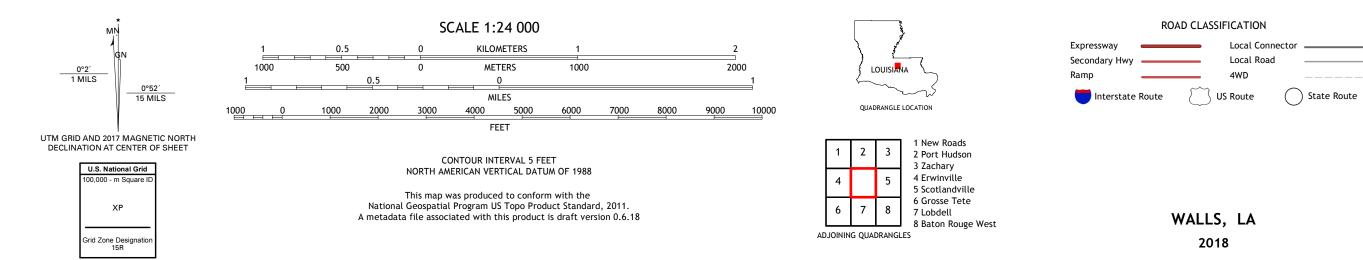
WALLS QUADRANGLE LOUISIANA 7.5-MINUTE SERIES





Produced by the United States Geological Survey North American Datum of 1983 (NAD83) World Geodetic System of 1984 (WGS84). Projection and 1 000-meter grid:Universal Transverse Mercator, Zone 15R This map is not a legal document. Boundaries may be generalized for this map scale. Private lands within government reservations may not be shown. Obtain permission before entering private lands.

lmagery..... Roads..... Names.....NAIP, August 2015 - October 2015U.S. Census Bureau, 2017GNIS, 1980 - 2018 Names......GNN, 1980 - 2018 Hydrography.....GNN, 1980 - 2018 Contours.....National Hydrography Dataset, 2004 - 2018 Boundaries.....Multiple sources; see metadata file 2014 - 2016 Public Land Survey System......BLM, 2015 Wetlands......BLM, 2015



NSN. 7643016369437 NGA REF NO. US GS X 24 K 4 7 3 3 4
