



This map was produced to conform with the National Geospatial Program US Topo Product Standard, 2011.

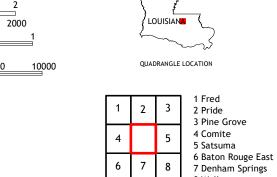
A metadata file associated with this product is draft version 0.6.18





XP

Grid Zone Designati 15R



4 Comite

8 Walker

ADJOINING QUADRANGLES



-90.8750°

30.6250°