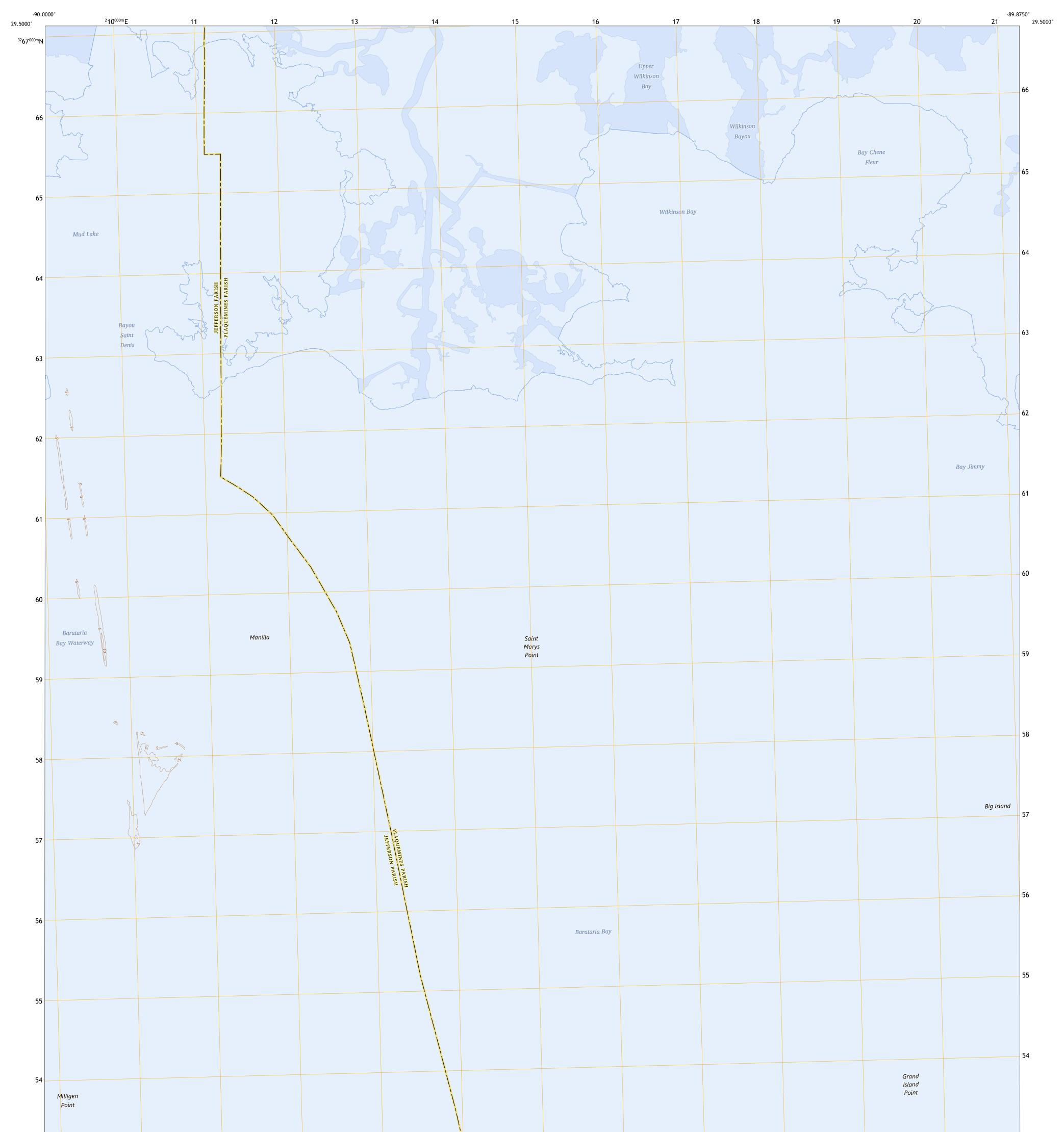



U.S. DEPARTMENT OF THE INTERIOR U.S. GEOLOGICAL SURVEY



WILKINSON BAY QUADRANGLE LOUISIANA 7.5-MINUTE SERIES





Produced by the United States Geological Survey North American Datum of 1983 (NAD83) World Geodetic System of 1984 (WGS84). Projection and 1 000-meter grid:Universal Transverse Mercator, Zone 15R\16R This map is not a legal document. Boundaries may be generalized for this map scale. Private lands within government reservations may not be shown. Obtain permission before entering private lands.

.....NAIP, July 2019 - July 2019NAIP, July 2019 - July 2019GNIS, 1980 - 2019GNIS, 1980 - 2019National Hydrography Dataset, 2011 - 2018National Elevation Dataset, 2008Multiple sources; see metadata file 2021 - 2022 Imagery..... Roads..... Names..... Hydrography.... Contours..... Boundaries.....Multiple Wetlands.... ...FWS National Wetlands Inventory Not Available

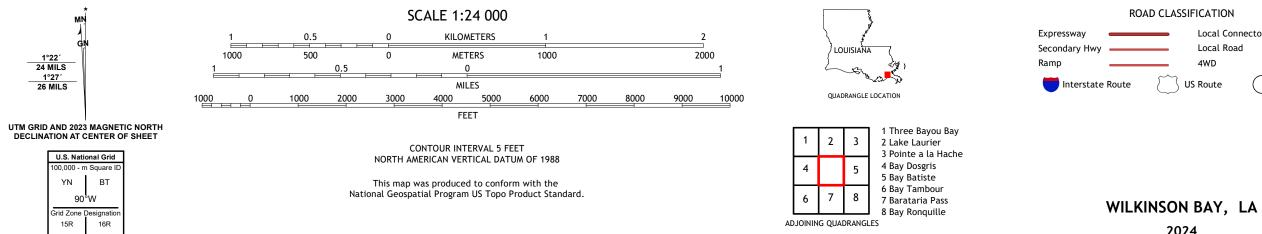
MŅ

90°W

90°W

1°22′ 24 MILS

1°27′ 26 MILS





2024

