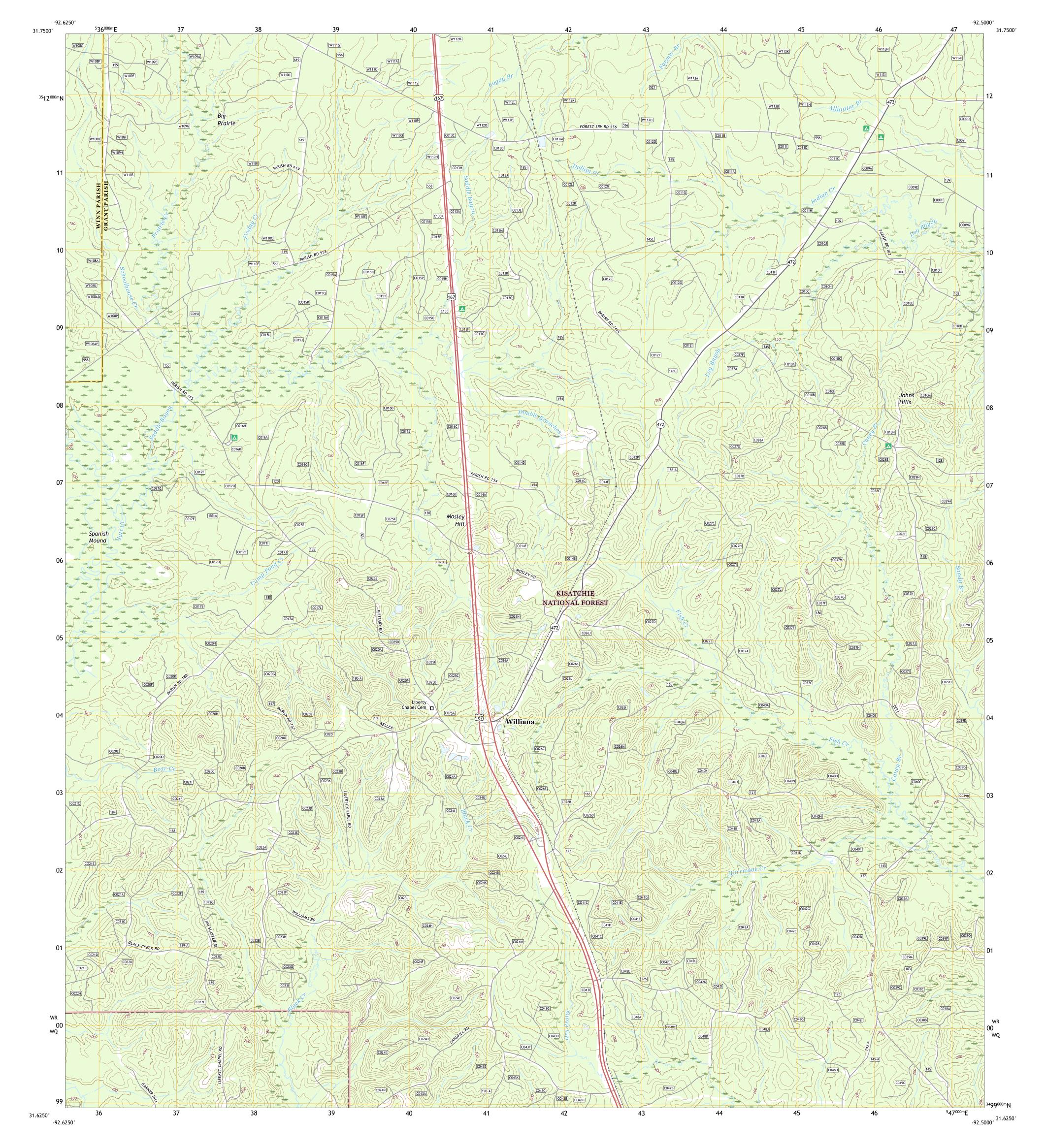


U.S. DEPARTMENT OF THE INTERIOR U.S. GEOLOGICAL SURVEY



USEST SEPARCE USEST SEPARCE

WILLIANA QUADRANGLE LOUISIANA 7.5-MINUTE SERIES



Produced by the United States Geological Survey North American Datum of 1983 (NAD83) World Geodetic System of 1984 (WGS84). Projection and 1 000-meter grid:Universal Transverse Mercator, Zone 15R This map is not a legal document. Boundaries may be generalized for this map scale. Private lands within government reservations may not be shown. Obtain permission before entering private lands.

.....NAIP, July 2015 - September 2015 Imagery... Roads.....

 Imagery.
 NAIP, July 2015 - September 2015

 Roads.
 U.S.
 Census
 Bureau,
 2017

 Roads
 within
 US
 Forest
 Service
 Lands.
 FSTopo
 Data

 with limited Forest
 Service updates, 2014 - 2017
 Names.
 GNIS, 1980 - 2016

 Hydrography.
 National
 Hydrography
 Dataset, 2002 - 2017

 Contours.
 Multiple
 sources; see
 metadata
 file
 2017

 Public
 Land
 Survey
 System.
 BLM, 2015
 2015

 Wetlands
 FWS
 National
 Wetlands
 Inventory
 1974

Public Land Survey System.... Wetlands.....FWS Nat Wetlands National Inventory 1974

ΜN

ĠΝ

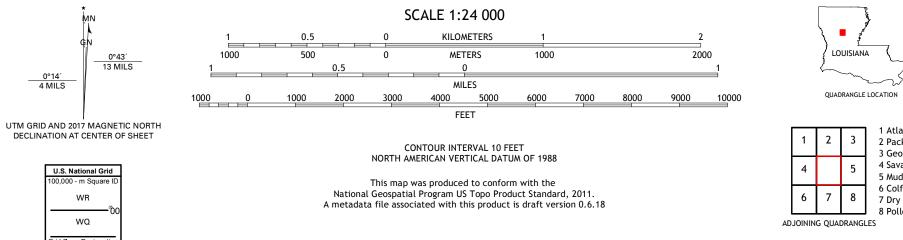
U.S. National Grid 100,000 - m Square ID

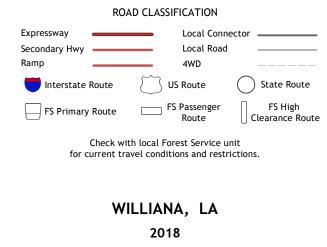
WR

WQ

Grid Zone Designat 15R

____0°14′ ____4 MILS





LOUISIANA

5

8

1 Atlanta

2 Packton

5 Mudville

7 Dry Prong

8 Pollock

6 Colfax

3 Georgetown

4 Savage Creek

NSN. 7 6 4 3 0 1 6 3 6 9 4 6 2 NGA REF NO. US GS X 2 4 K 7 2 0 7 3