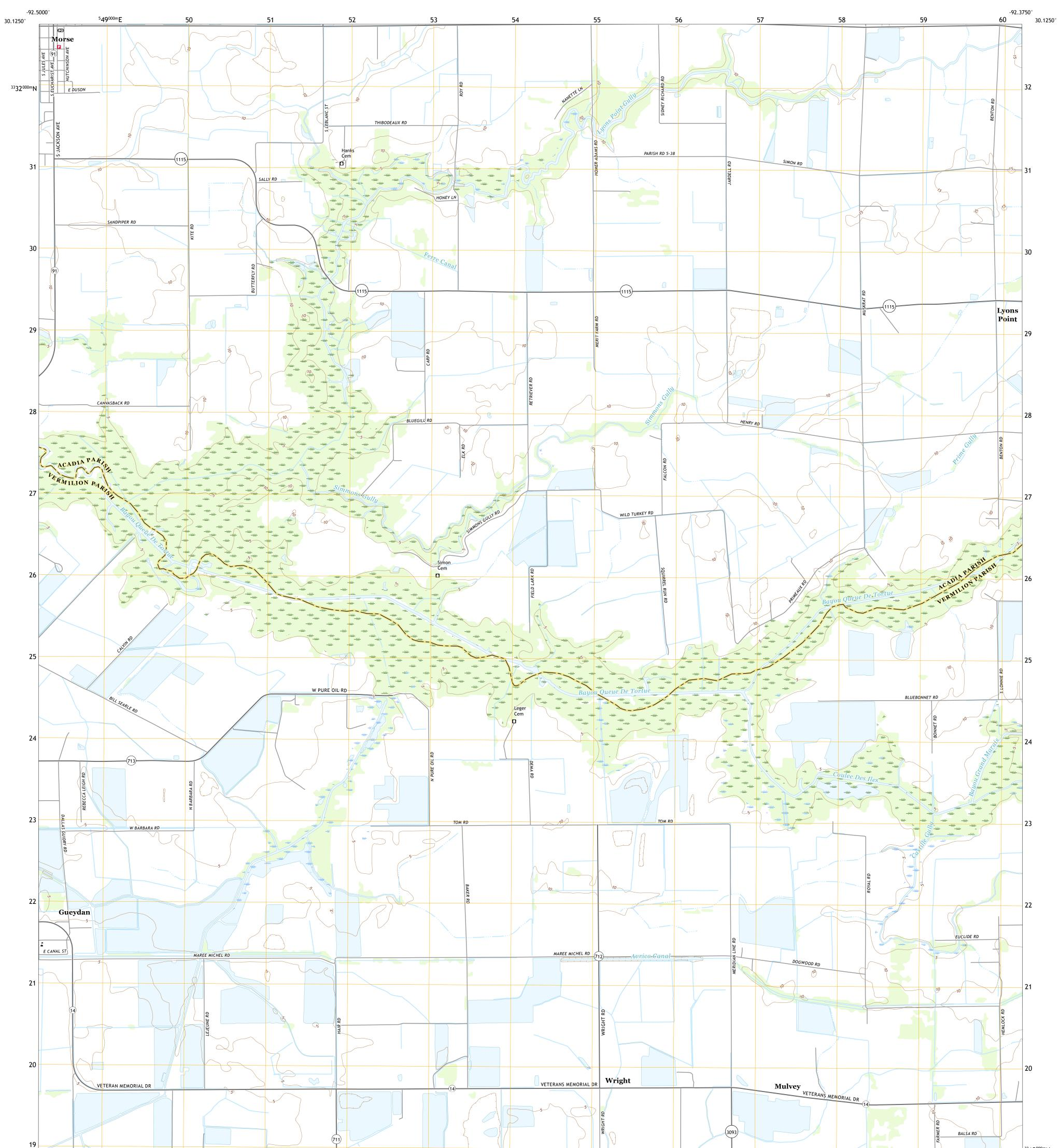



U.S. DEPARTMENT OF THE INTERIOR U.S. GEOLOGICAL SURVEY



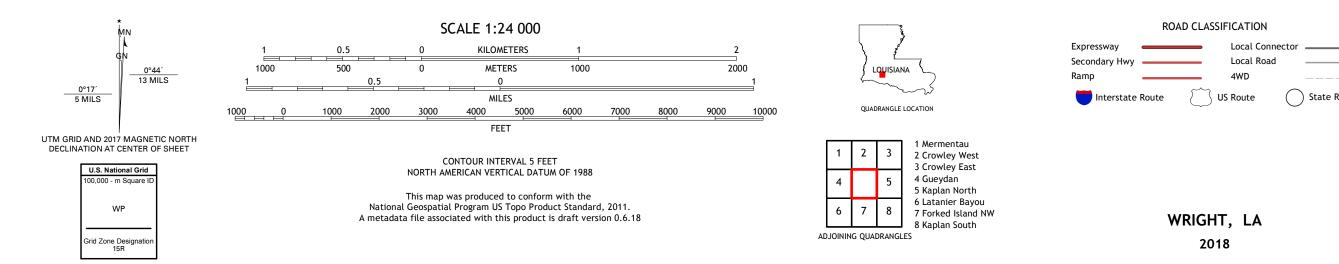
WRIGHT QUADRANGLE LOUISIANA 7.5-MINUTE SERIES





Produced by the United States Geological Survey North American Datum of 1983 (NAD83) World Geodetic System of 1984 (WGS84). Projection and 1 000-meter grid:Universal Transverse Mercator, Zone 15R This map is not a legal document. Boundaries may be generalized for this map scale. Private lands within government reservations may not be shown. Obtain permission before entering private lands.

Imagery.... Roads..... Names.....NAIP, August 2015 - October 2015 U.S. Census Bureau, 2017GNIS, 1980 - 2016 Names......GNN, 1980 - 2016 Hydrography.....GNN, 1980 - 2018 Contours.....National Hydrography Dataset, 2006 - 2018 Boundaries......Multiple sources; see metadata file 2014 - 2016 Public Land Survey System......BLM, 2015 Wetlands......BLM, 2015



NSN. 7 6 4 3 0 1 6 3 6 9 4 7 3 0GS X 2 4 K 4 9 9 1 4

State Route