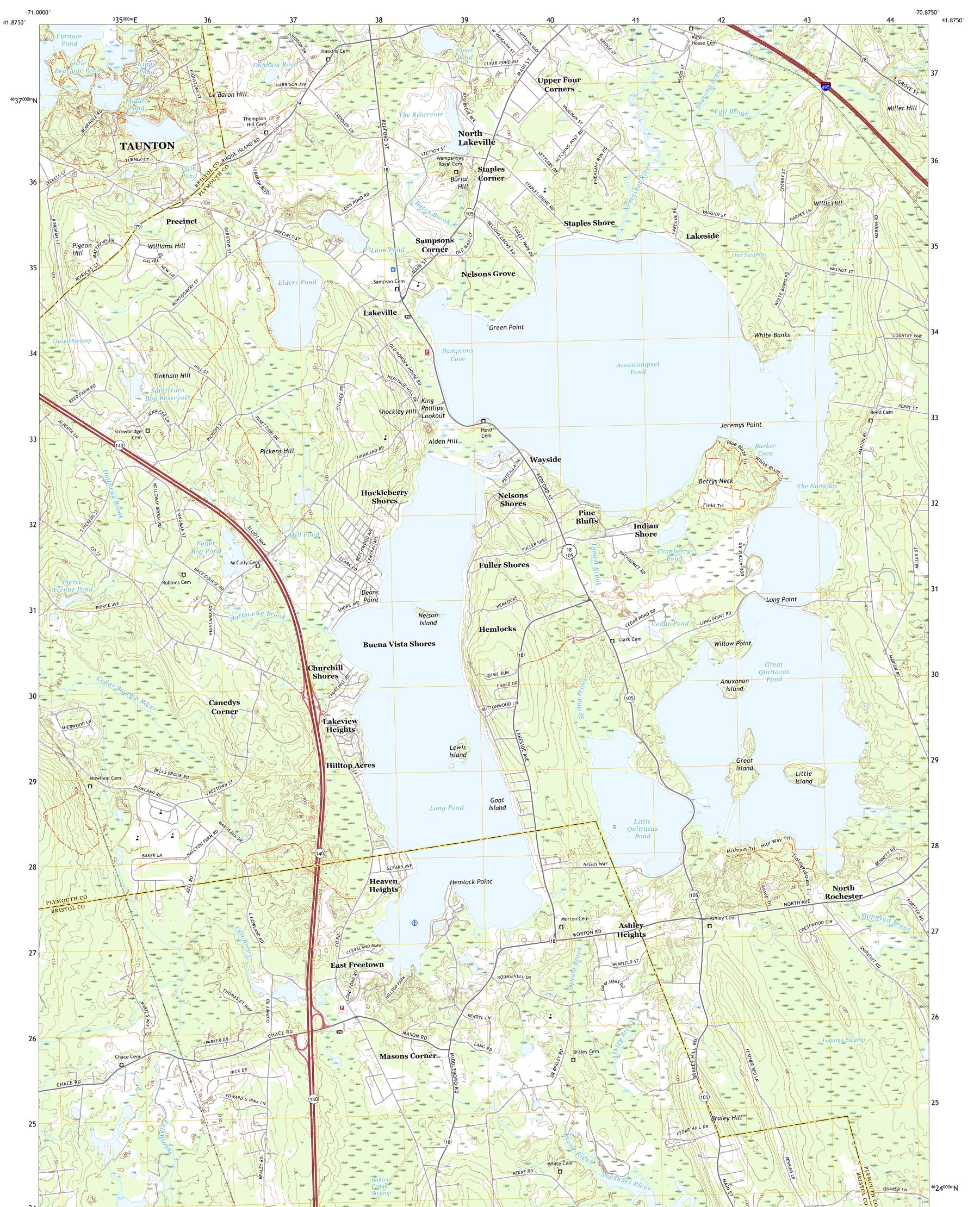
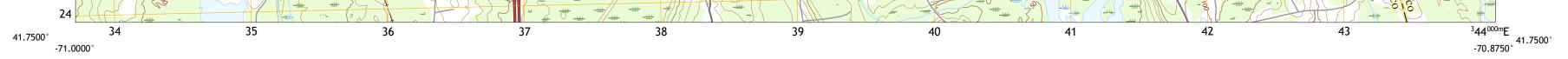
Science for a changing world

U.S. DEPARTMENT OF THE INTERIOR U.S. GEOLOGICAL SURVEY



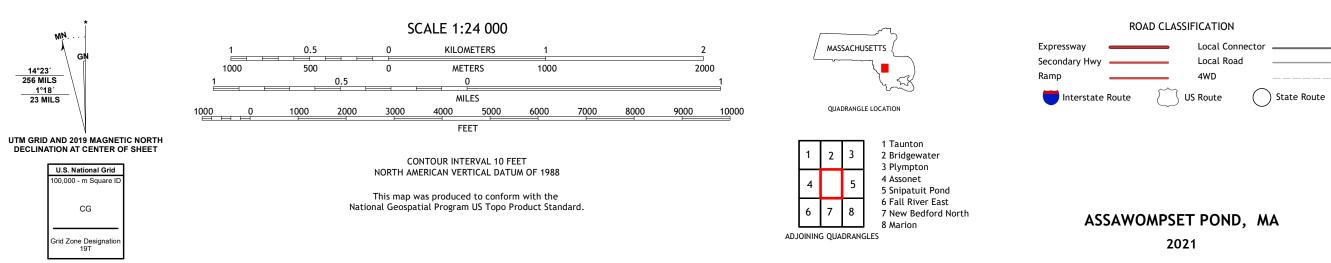
ASSAWOMPSET POND QUADRANGLE MASSACHUSETTS 7.5-MINUTE SERIES





Produced by the United States Geological Survey North American Datum of 1983 (NAD83) World Geodetic System of 1984 (WGS84). Projection and 1 000-meter grid:Universal Transverse Mercator, Zone 19T This map is not a legal document. Boundaries may be generalized for this map scale. Private lands within government reservations may not be shown. Obtain permission before entering private lands.

Imagery......NAIP, August 2018 - September 2018Roads......NAIP, August 2018 - September 2018Roads......National Hydrography......GNIS, 1974 - 2020Hydrography.....National Hydrography Dataset, 2004 - 2019Contours.....National Elevation Dataset, 2012Boundaries.....Multiple sources; see metadata file 2018 - 2019Wetlands.....FWS National Wetlands Inventory 1992 - 2011



NSN. 7 6 4 3 0 1 6 3 6 9 4 8 2 NGA REF NO. USGSX24K1718