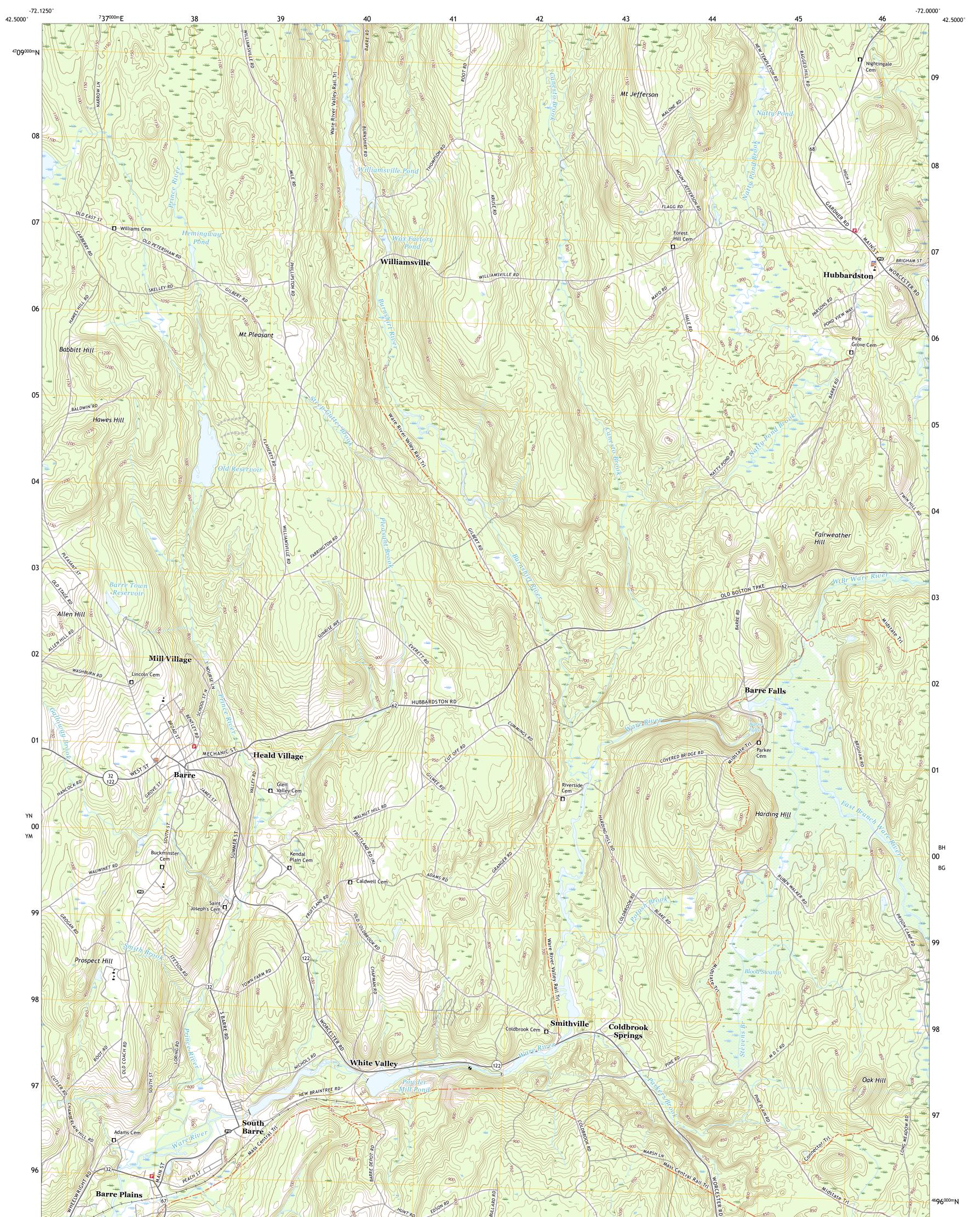
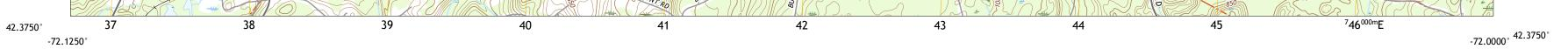


U.S. DEPARTMENT OF THE INTERIOR U.S. GEOLOGICAL SURVEY



BARRE QUADRANGLE MASSACHUSETTS - WORCESTER COUNTY 7.5-MINUTE SERIES





Produced by the United States Geological Survey North American Datum of 1983 (NAD83) World Geodetic System of 1984 (WGS84). Projection and 1 000-meter grid:Universal Transverse Mercator, Zone 18T This map is not a legal document. Boundaries may be generalized for this map scale. Private lands within government reservations may not be shown. Obtain permission before entering private lands.

 Imagery......NAIP, October 2018 - October 2018

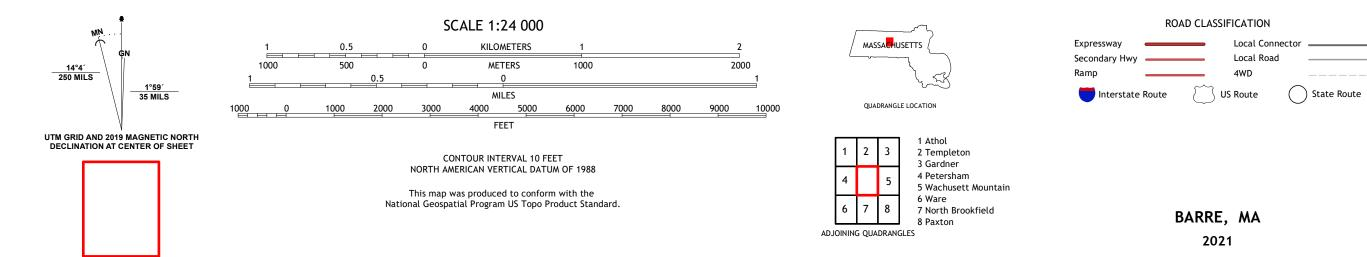
 Roads......U.S.
 Census
 Bureau,
 2018

 Names......GNIS, 1974 - 2020

 Hydrography.....National
 Hydrography Dataset,
 1899 - 2021

 Contours.....National
 Elevation
 Dataset,
 2019

 Wetlands......FWS
 National
 Wetlands
 Inventory
 2008



NSN. 7 6 4 3 0 1 6 3 6 9 4 8 7 NGA REF NO. US GS X 2 4 K 2 4 6 7