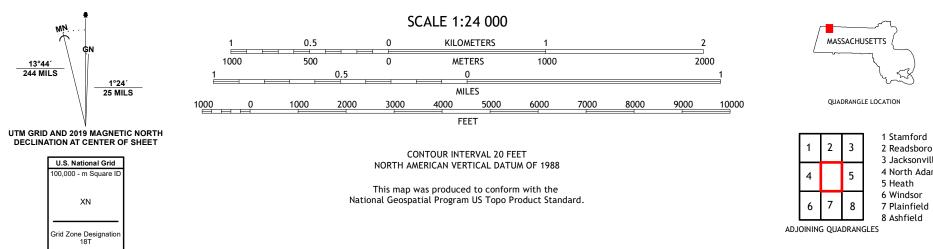
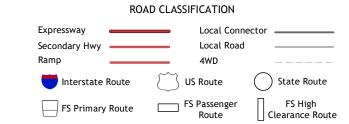


Produced by the United States Geological Survey North American Datum of 1983 (NAD83) World Geodetic System of 1984 (WGS84). Projection and 1 000-meter grid:Universal Transverse Mercator, Zone 18T This map is not a legal document. Boundaries may be generalized for this map scale. Private lands within government reservations may not be shown. Obtain permission before entering private lands.

Imagery.....NAIP, August 2018 - August 2018 Roads.....U.S. Census Bureau, 2016 - 2018 Roads within US Forest Service Lands......FSTopo Data Names..... Hydrography... Contours..... Boundaries... Wetlands......FWS National Wetlands Inventory 1975 - 2008






53

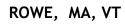
1 Stamford

2 Readsboro

3 Jacksonville

4 North Adams 5 Heath





## 2021

## NSN. 7643016369623 NGA REF NO. US GS X 24 K 38 798