


Produced by the United States Geological Survey

World Geodetic System of 1984 (WGS84). Projection and

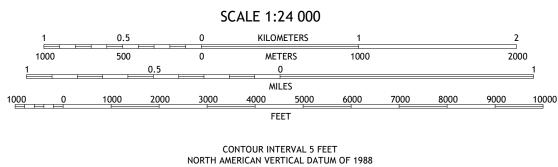
1 000-meter grid:Universal Transverse Mercator, Zone 18S

This map is not a legal document. Boundaries may be

North American Datum of 1983 (NAD83)

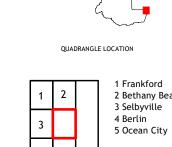


Grid Zone Designati 18S



This map was produced to conform with the National Geospatial Program US Topo Product Standard, 2011.

A metadata file associated with this product is draft version 0.6.18



ADJOINING QUADRANGLES

4WD

US Route

Secondary Hwy

Interstate Route

Ramp