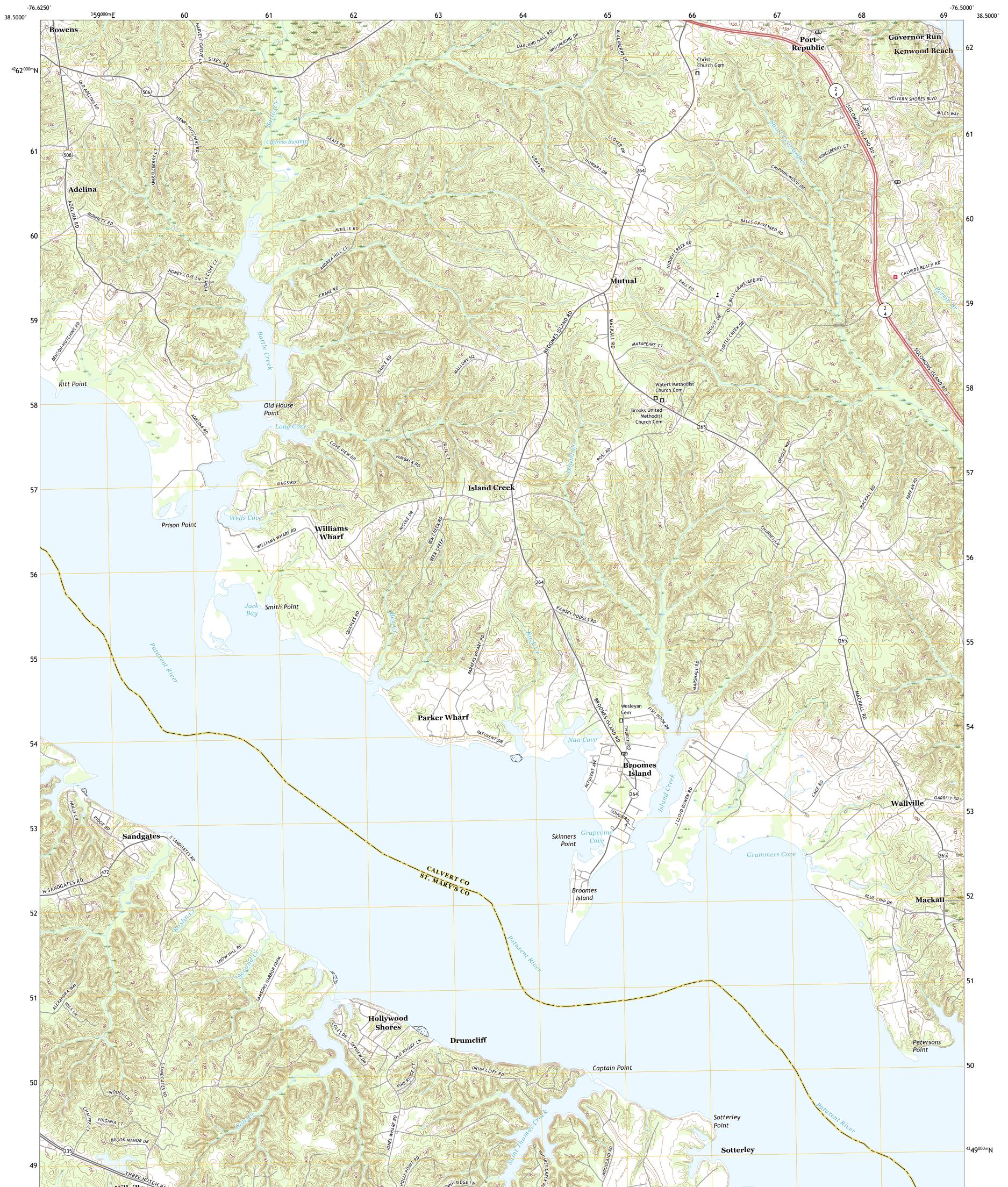


U.S. DEPARTMENT OF THE INTERIOR U.S. GEOLOGICAL SURVEY




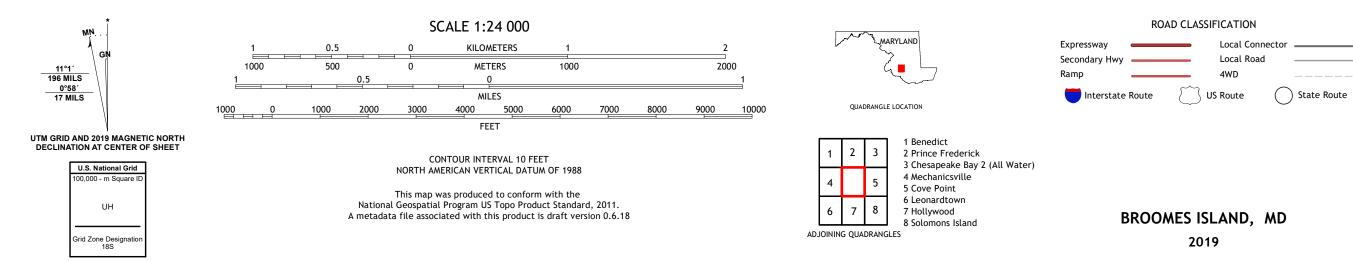
BROOMES ISLAND QUADRANGLE MARYLAND 7.5-MINUTE SERIES





Produced by the United States Geological Survey North American Datum of 1983 (NAD83) World Geodetic System of 1984 (WGS84). Projection and 1 000-meter grid:Universal Transverse Mercator, Zone 18S This map is not a legal document. Boundaries may be generalized for this map scale. Private lands within government reservations may not be shown. Obtain permission before entering private lands.





NSN. 7643016369717 NGA REF NO. USGSX24 K5671