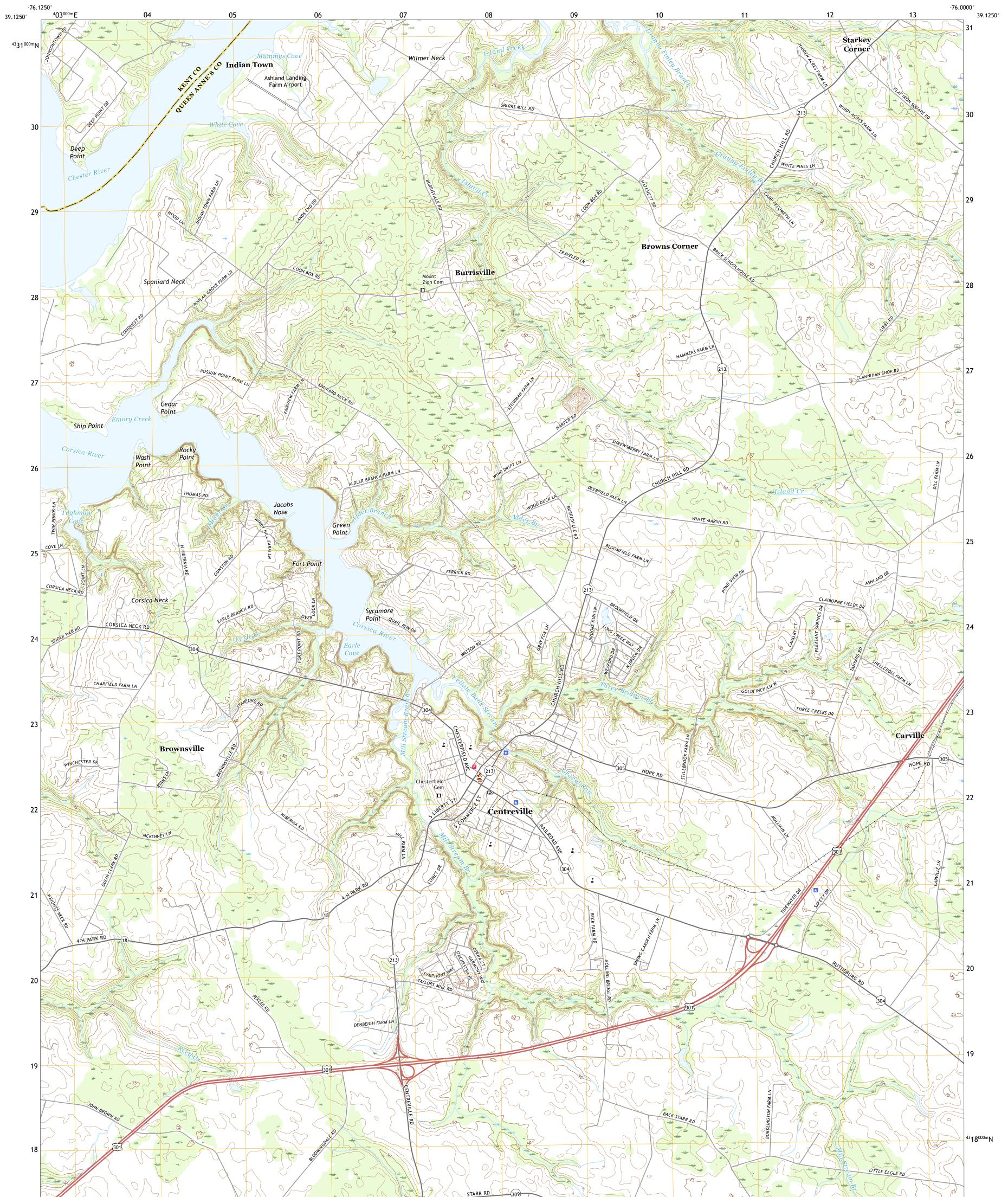
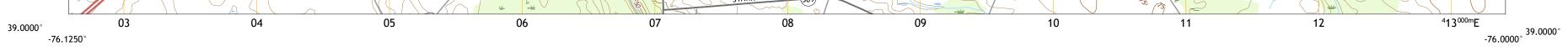


U.S. DEPARTMENT OF THE INTERIOR U.S. GEOLOGICAL SURVEY





CENTREVILLE QUADRANGLE MARYLAND 7.5-MINUTE SERIES





Produced by the United States Geological Survey North American Datum of 1983 (NAD83) World Geodetic System of 1984 (WGS84). Projection and 1 000-meter grid:Universal Transverse Mercator, Zone 185 This map is not a legal document. Boundaries may be generalized for this map scale. Private lands within government reservations may not be shown. Obtain permission before entering private lands.





ROAD CLASSIFICATION Local Connector Local Road ____ 4WD US Route State Route