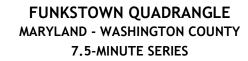
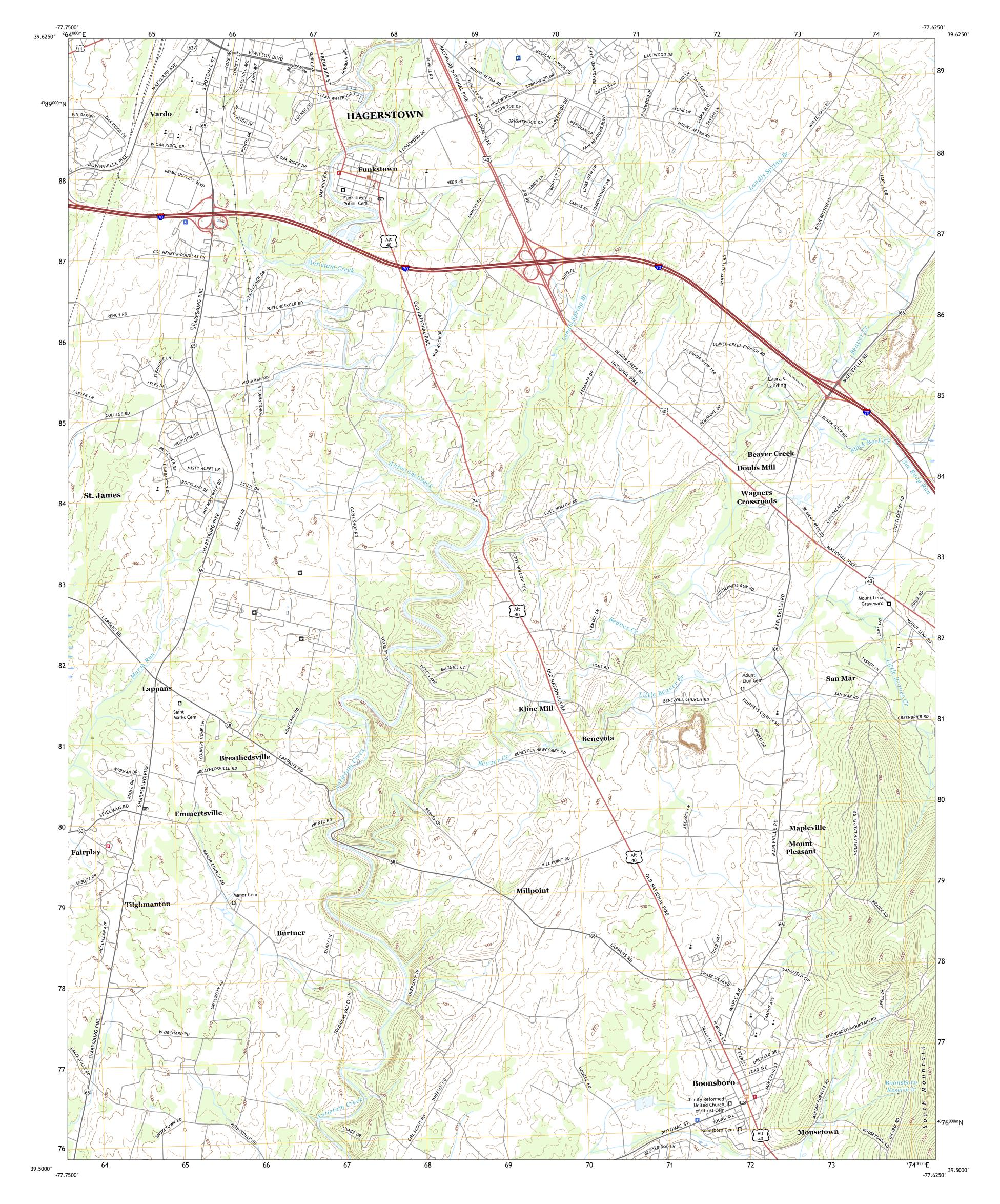


U.S. DEPARTMENT OF THE INTERIOR U.S. GEOLOGICAL SURVEY

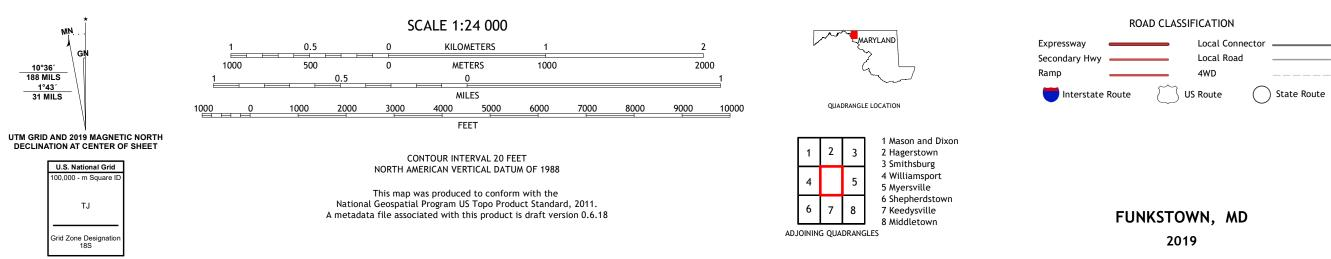






Produced by the United States Geological Survey North American Datum of 1983 (NAD83) World Geodetic System of 1984 (WGS84). Projection and 1 000-meter grid: Universal Transverse Mercator, Zone 18S This map is not a legal document. Boundaries may be generalized for this map scale. Private lands within government reservations may not be shown. Obtain permission before entering private lands.

...........NAIP, July 2015 - September 2015 U.S. Census Bureau, 2016GNIS, 1979 - 2019 Imagery.... Roads..... Names.....National Hydrography Dataset, 2001 - 2019National Elevation Dataset, 2013 - 2019Multiple sources; see metadata file 2017 - 2018 Hydrography..... Contours.. Boundaries... ..FWS National Wetlands Inventory 1980 - 1982 Wetlands...



NSN. 7 6 4 3 0 1 6 3 6 9 7 7 4 NGA REF NO. US GSX24 K 1 6 5 8 8
