


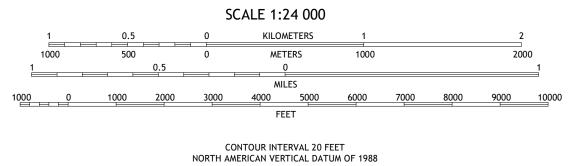
Produced by the United States Geological Survey



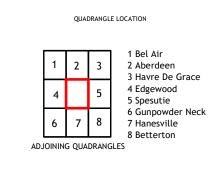
UJ

Grid Zone Designati 18S

VJ



This map was produced to conform with the National Geospatial Program US Topo Product Standard, 2011. A metadata file associated with this product is draft version 0.6.18



Secondary Hwy -

Interstate Route

Ramp