
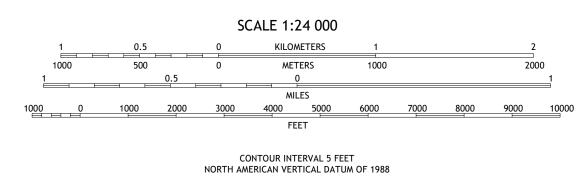


..FWS National Wetlands Inventory 1990 - 2000

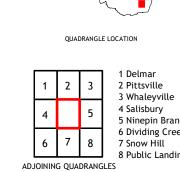
Produced by the United States Geological Survey



Grid Zone Designation



This map was produced to conform with the National Geospatial Program US Topo Product Standard, 2011. A metadata file associated with this product is draft version 0.6.18



4 Salisbury 5 Ninepin Branch 6 Dividing Creek 7 Snow Hill 8 Public Landing