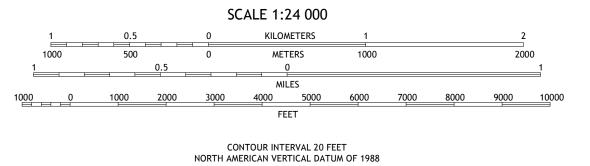
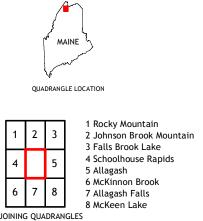


DN

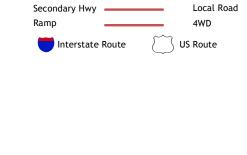
Grid Zone Designation



This map was produced to conform with the National Geospatial Program US Topo Product Standard, 2011. A metadata file associated with this product is draft version 0.6.18



ADJOINING QUADRANGLES



ROAD CLASSIFICATION

BIG RAPIDS, ME

2018

Local Connector —

State Route

