


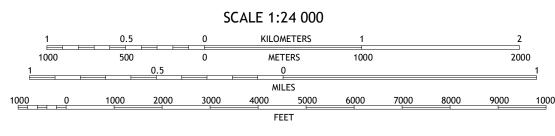
Wetlands...

..FWS National Wetlands Inventory Not Available



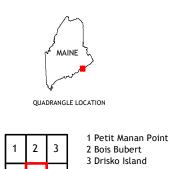
EK

Grid Zone Designation



CONTOUR INTERVAL 10 FEET
NORTH AMERICAN VERTICAL DATUM OF 1988

This map was produced to conform with the
National Geospatial Program US Topo Product Standard, 2011.
A metadata file associated with this product is draft version 0.6.18



ADJOINING QUADRANGLES

4 Petit Manan Point OE S

ROAD CLASSIFICATION

Expressway Local Connector Local Road 4WD State Route

US Route State Route