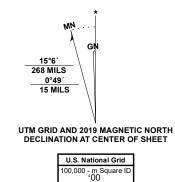


Wetlands...

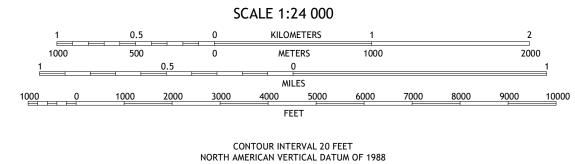
..FWS National Wetlands Inventory 2001 - 2004



CJ

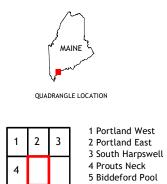
Grid Zone Designati 19T

DJ



This map was produced to conform with the

National Geospatial Program US Topo Product Standard.



ADJOINING QUADRANGLES

