
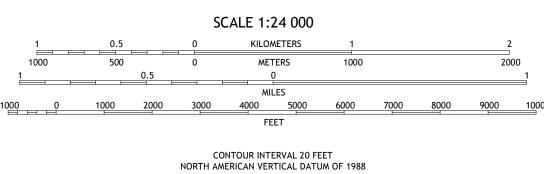


..FWS National Wetlands Inventory 2001 - 2004

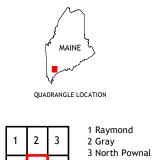


CJ

Grid Zone Designation



This map was produced to conform with the National Geospatial Program US Topo Product Standard, 2011. A metadata file associated with this product is draft version 0.6.18



ADJOINING QUADRANGLES

4 North Windham 5 Yarmouth

6 Gorham 7 Portland West

8 Portland East

