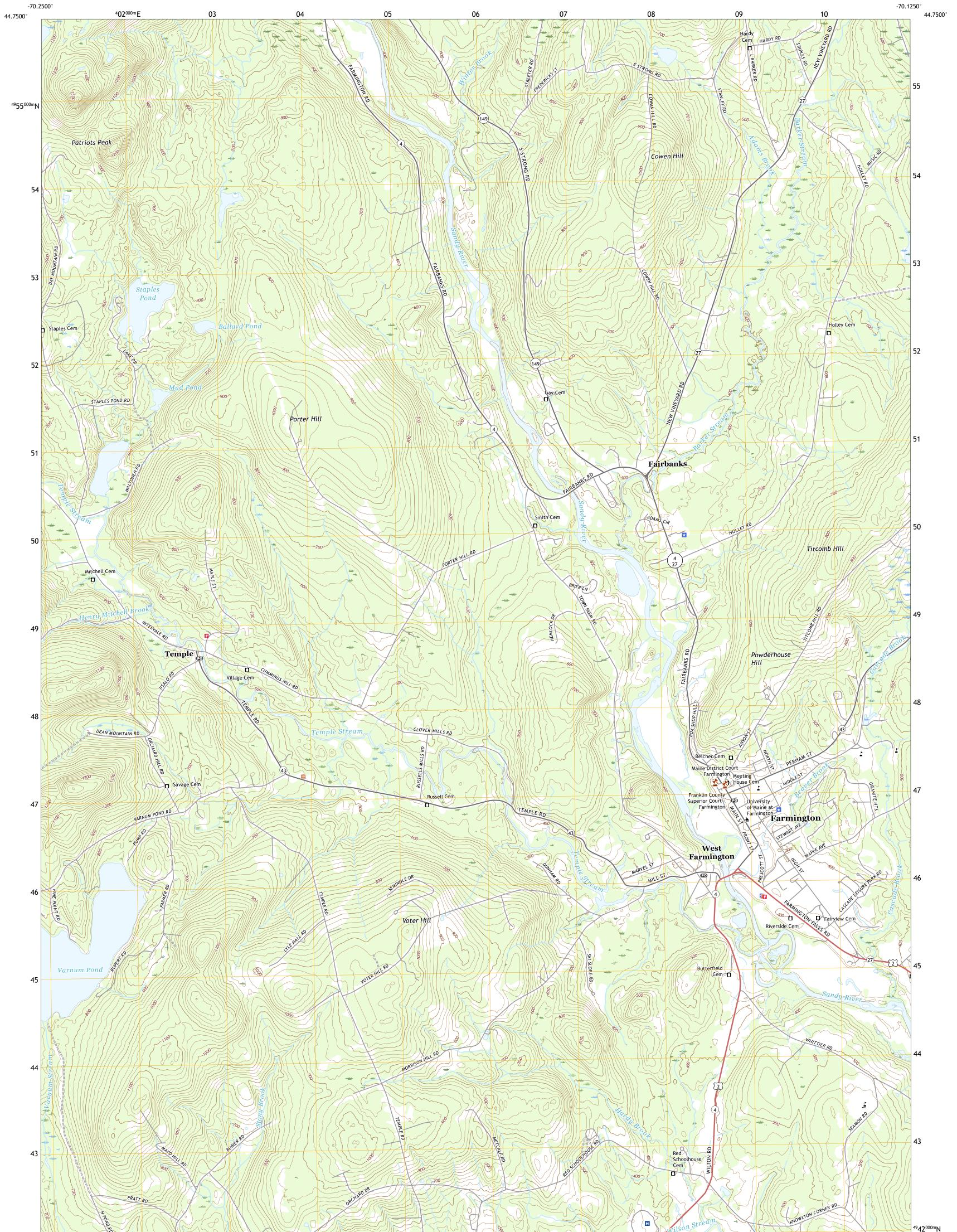





FARMINGTON QUADRANGLE MAINE - FRANKLIN COUNTY 7.5-MINUTE SERIES





Produced by the United States Geological Survey North American Datum of 1983 (NAD83) World Geodetic System of 1984 (WGS84). Projection and 1 000-meter grid:Universal Transverse Mercator, Zone 19T This map is not a legal document. Boundaries may be generalized for this map scale. Private lands within government reservations may not be shown. Obtain permission before entering private lands.



MN.

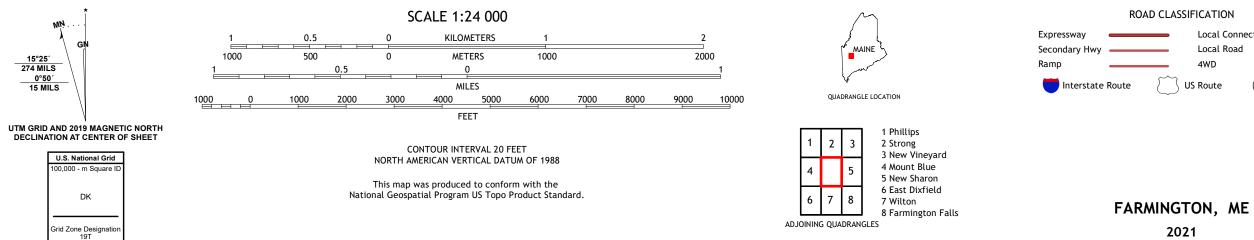
U.S. National Grid 100,000 - m Square ID

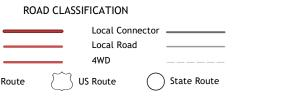
DK

Grid Zone Designation 19T

15°25′ 274 MILS

0°50′ 15 MILS





2021

