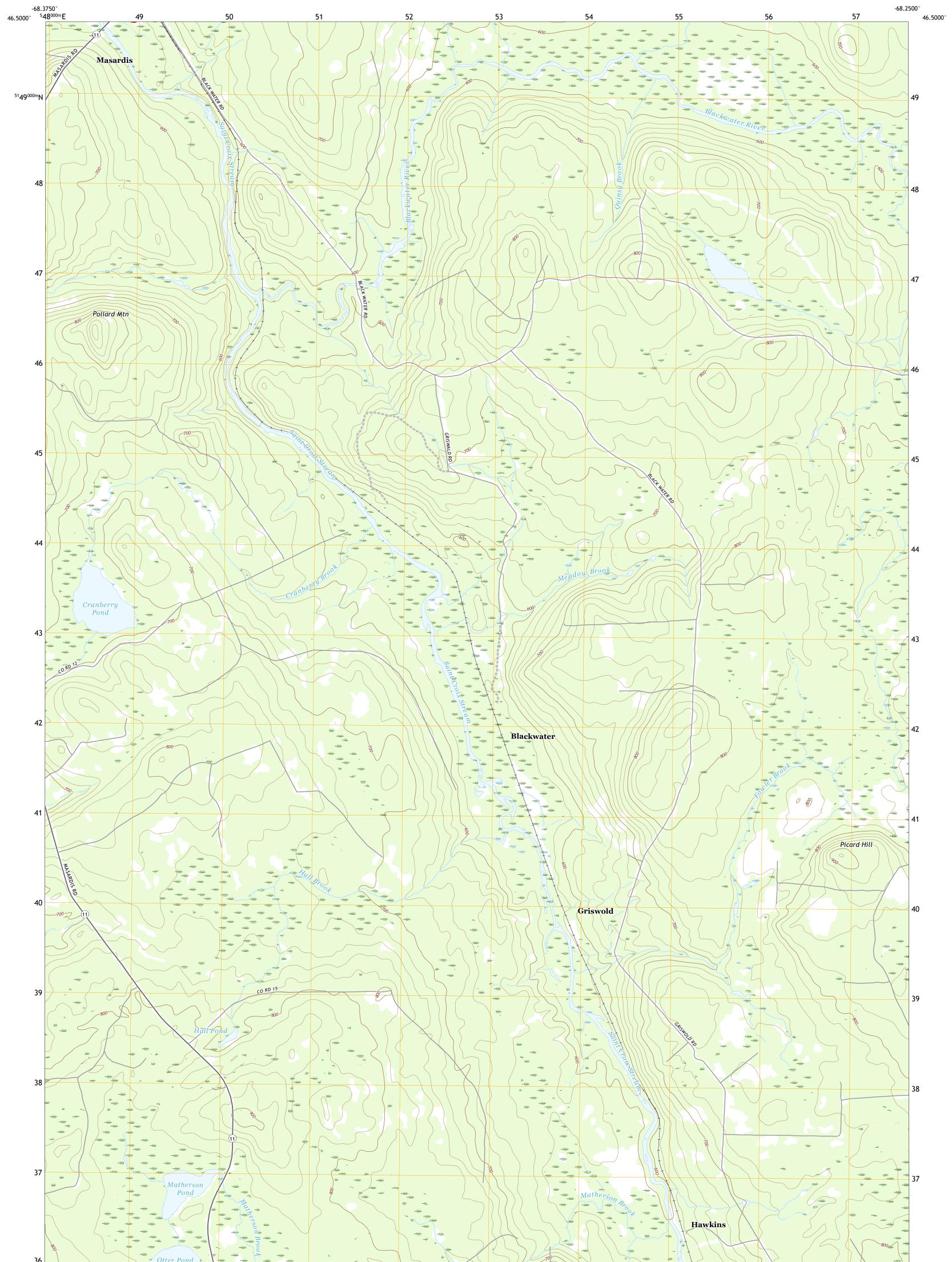
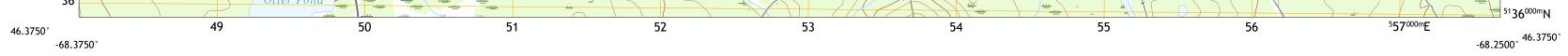
Science for a changing world U.S. DEPARTMENT OF THE INTERIOR U.S. GEOLOGICAL SURVEY



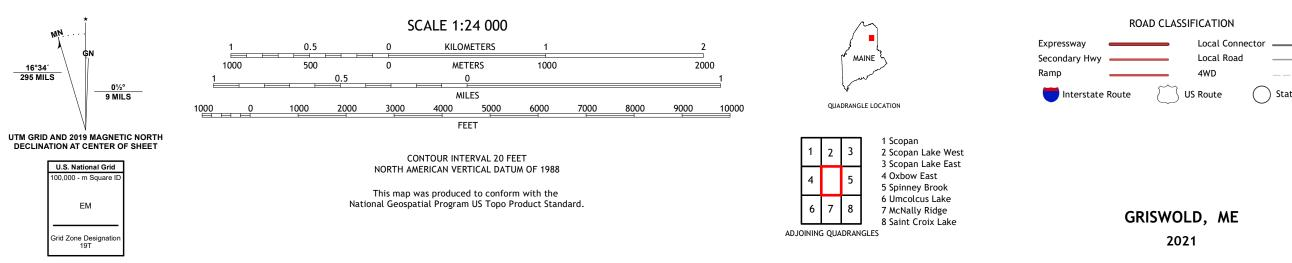
GRISWOLD QUADRANGLE MAINE - AROOSTOOK COUNTY 7.5-MINUTE SERIES





**Produced by the United States Geological Survey** North American Datum of 1983 (NAD83) World Geodetic System of 1984 (WGS84). Projection and 1 000-meter grid:Universal Transverse Mercator, Zone 19T This map is not a legal document. Boundaries may be generalized for this map scale. Private lands within government reservations may not be shown. Obtain permission before entering private lands.

Imagery..... Roads..... Names..... Hydrography.... Contours..... Boundaries.....Multij Wetlands.... ...FWS National Wetlands Inventory 1984 - 1985





\_\_\_\_

State Route