


Produced by the United States Geological Survey
North American Datum of 1983 (NAD83)
World Geodetic System of 1984 (WGS84). Projection and
1 000-meter grid:Universal Transverse Mercator, Zone 19T
This map is not a legal document. Boundaries may be
generalized for this map scale. Private lands within government
reservations may not be shown. Obtain permission before

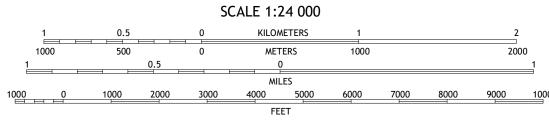
Wetlands....

...FWS National Wetlands Inventory Not Available

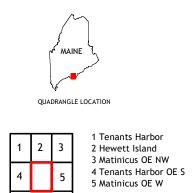


DJ

Grid Zone Designation 19T







ADJOINING QUADRANGLES



HEWETT ISLAND OE S, ME 2021

