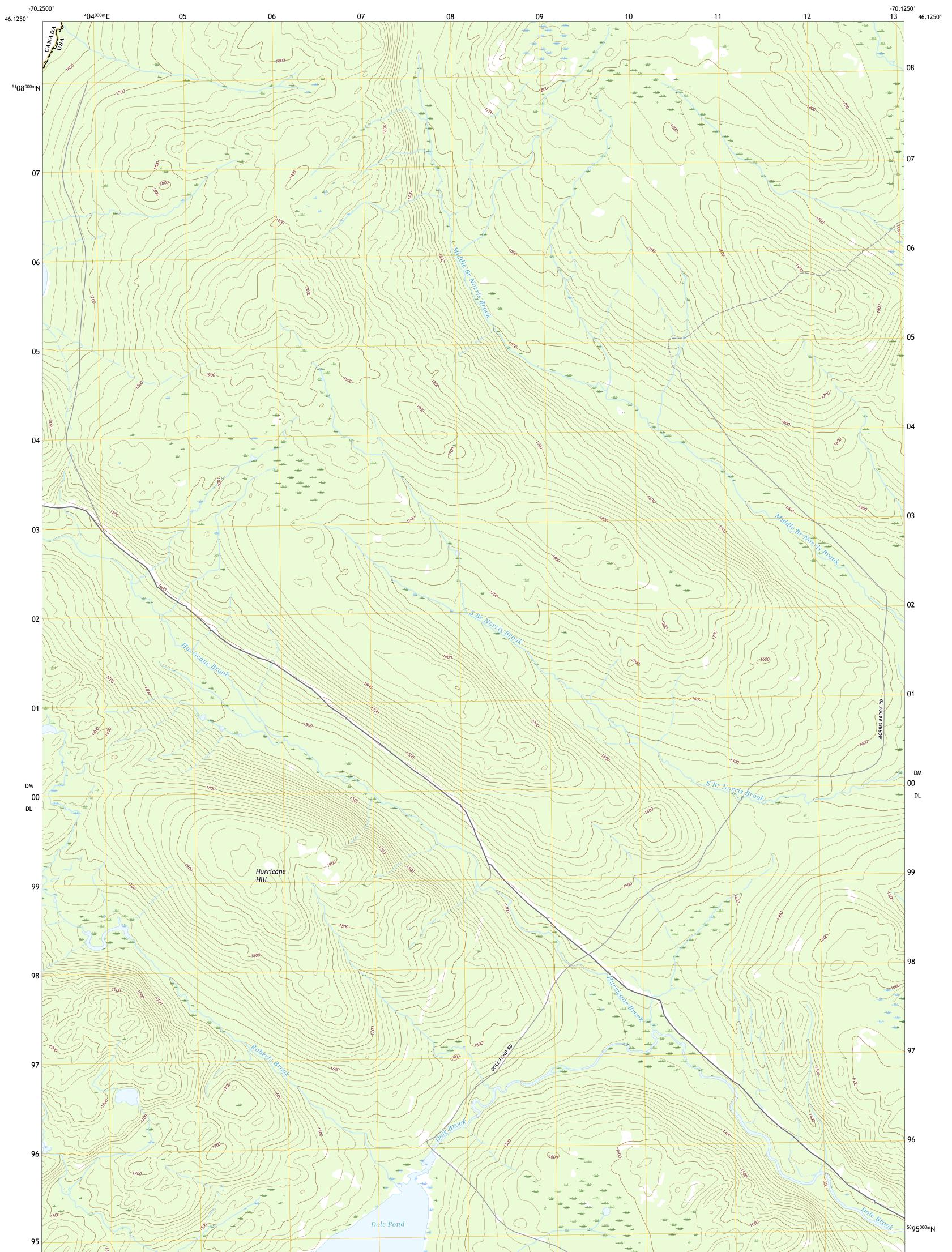
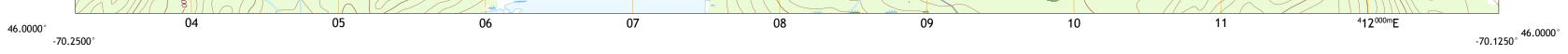


U.S. DEPARTMENT OF THE INTERIOR U.S. GEOLOGICAL SURVEY



HURRICANE HILL QUADRANGLE MAINE - SOMERSET COUNTY 7.5-MINUTE SERIES





Produced by the United States Geological Survey North American Datum of 1983 (NAD83) World Geodetic System of 1984 (WGS84). Projection and 1 000-meter grid:Universal Transverse Mercator, Zone 19T This map is not a legal document. Boundaries may be generalized for this map scale. Private lands within government reservations may not be shown. Obtain permission before entering private lands.

 Imagery......NAIP, August 2015 - November 2015

 Roads......U.S.
 Census

 Bureau,
 2017

 Names......GNIS, 1980 - 2013

 Hydrography.....National
 Hydrography Dataset,

 Contours.....National
 Elevation

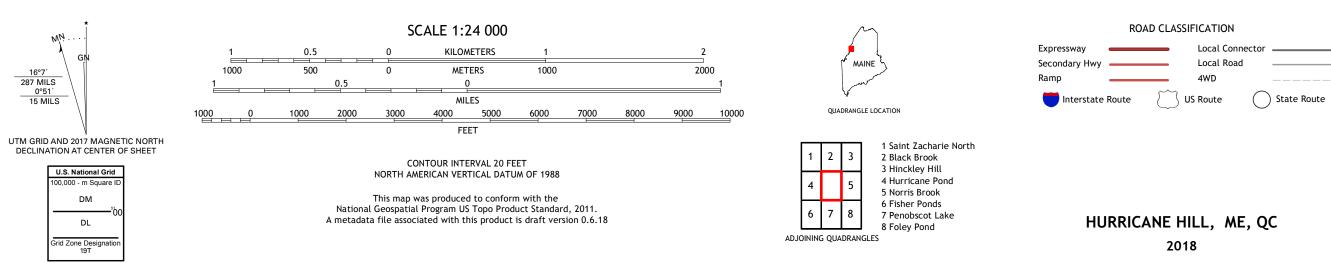
 Dataset,
 2008

 Boundaries.....Multiple
 sources; see

 Wetlands......FWS
 National

 Wetlands
 Inventory

 1986



## NGA REF NO. US GSX24 K21581