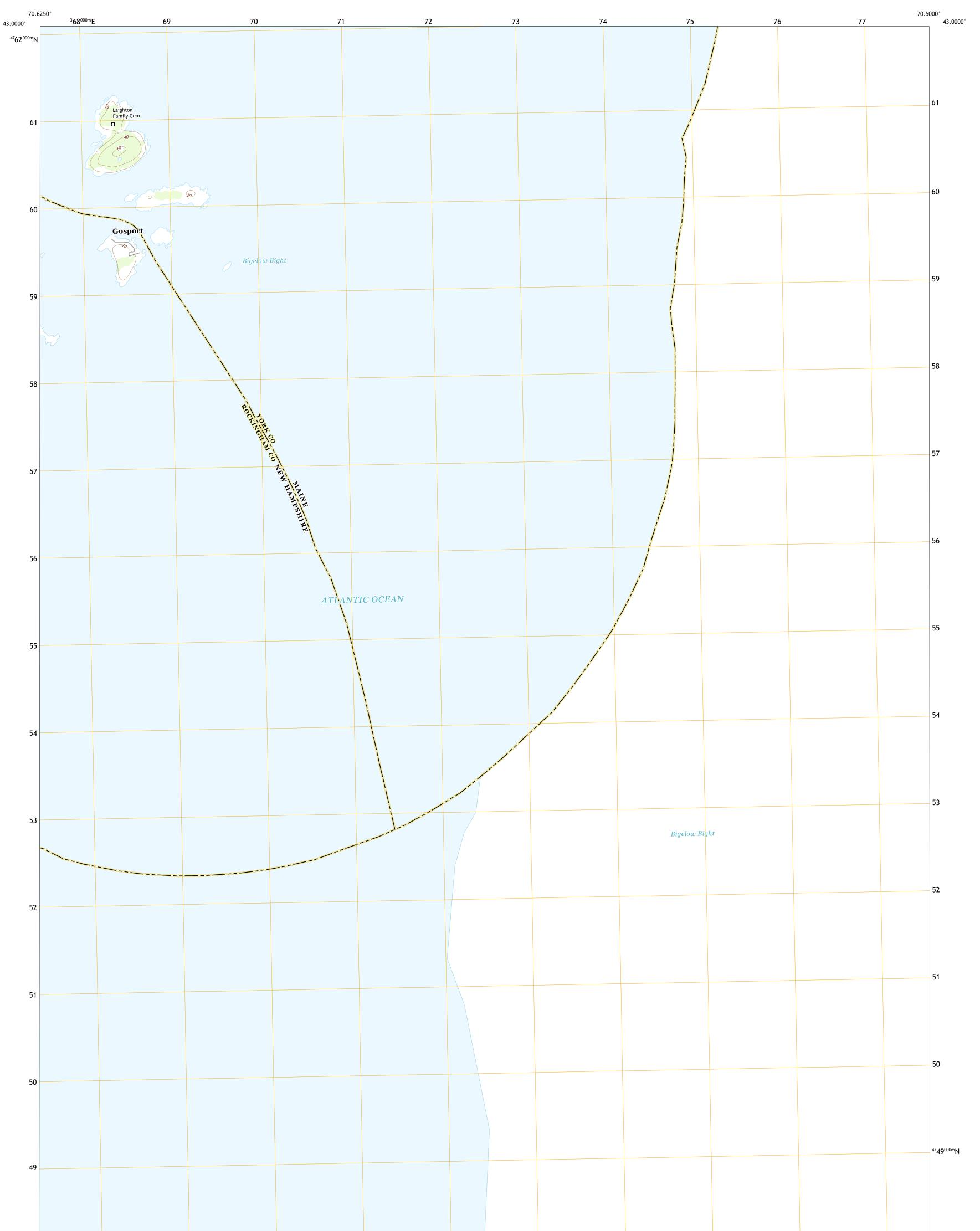





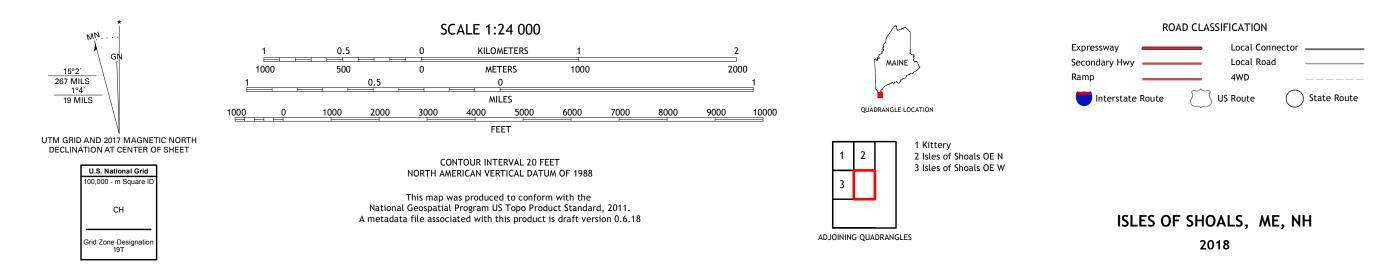
ISLES OF SHOALS QUADRANGLE MAINE - NEW HAMPSHIRE 7.5-MINUTE SERIES





Produced by the United States Geological Survey North American Datum of 1983 (NAD83) World Geodetic System of 1984 (WGS84). Projection and 1 000-meter grid:Universal Transverse Mercator, Zone 19T This map is not a legal document. Boundaries may be generalized for this map scale. Private lands within government reservations may not be shown. Obtain permission before entering private lands.

Imagery......NAIP, July 2015 - October 2016Roads......U.S.Bureau, 2017Names......GNIS, 1974 - 2015Hydrography.....National Hydrography Dataset, 2005 - 2016Contours.....National Elevation Dataset, 2012Boundaries.....Multiple sources; see metadata file 2014 - 2016Wetlands......FWSNational WetlandsInventory2012



## NSN. 7 6 4 3 0 1 6 3 7 0 1 8 9 NGA REF NO. US GS X 2 4 K 7 4 9 1 0